
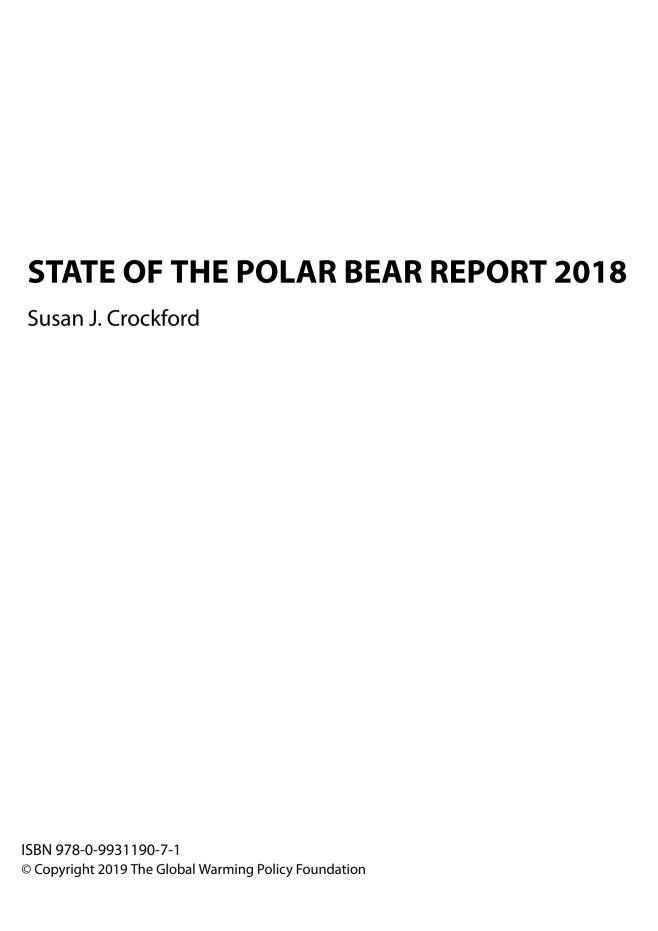


STATE OF THE POLAR BEAR REPORT 2018

Susan J. Crockford







Contents

For	Foreword	
Abo	out the author	vi
Exe	ecutive summary	vii
1	Introduction	1
2	Conservation status	2
3	Population size Global Subpopulations by ecoregion	3 3 3
4	Population trends The problem of statistical confidence	12 14
5	Habitat status Global sea ice Sea ice loss by subpopulation Freeze-up and breakup date changes for Hudson Bay	16 16 19 19
6	Prey base Polar bears, seals, and sea ice Seal numbers	21 21 22
7	Health and survival Body condition Effect of record low winter ice Hybridization Effect of contaminants Swimming bears Denning on land Ice-free period on land Threats from oil exploration and extraction in Alaska Litter sizes	23 23 25 25 26 26 26 27 27
8	Evidence of flexibility Den locations Feeding locations Genetics	28 28 28 29
9	Human/Bear interactions	30

	Attacks on humans	30
	Problem bears and attacks in winter/spring	30
	Problem bears and attacks in summer and autumn	33
10	Discussion	35
Not	res	38
Bibl	liography	39

Foreword

From 1972 until 2010,¹ the Polar Bear Specialist Group (PBSG) of the International Union for the Conservation of Nature (IUCN) published comprehensive status reports every four years or so, as proceedings of their official meetings, making them available in electronic format. Until 2018 – a full eight years after its last report – the PBSG had disseminated information only on its website, updated (without announcement) at its discretion. In April 2018, the PBSG finally produced a standalone proceedings document from its 2016 meeting, although most people would have been unaware that this document existed unless they visited the PBSG website.

This State of the Polar Bear Report is intended to provide a yearly update of the kind of content available in those occasional PBSG meeting reports, albeit with more critical commentary regarding some of the inconsistencies and sources of bias present in the corpus of reports and papers. It is a summary of the state of polar bears in the Arctic since 2014, relative to historical records, based on a review of the recent and historical scientific literature. It is intended for a wide audience, including scientists, teachers, students, decision-makers and the general public interested in polar bears and Arctic ecology.

About the author

Dr Susan Crockford is an evolutionary biologist and has been working for 35 years in archaeo-zoology, paleozoology and forensic zoology.² She is an adjunct professor at the University of Victoria, British Columbia, but works full time for a private consulting company she co-owns (Pacific Identifications Inc). She is the author of *Rhythms of Life: Thyroid Hormone and the Origin of Species, Eaten: A Novel* (a polar bear attack thriller), *Polar Bear Facts and Myths* (for ages seven and up, also available in French and German), *Polar Bears Have Big Feet* (for preschoolers), and the fully referenced *Polar Bears: Outstanding Survivors of Climate Change*,³ as well as a scientific paper on polar bear conservation status.⁴ She has authored several earlier briefing papers and videos for GWPF on the subjects of polar bears and walrus.⁵ Susan Crockford blogs at www.polarbearscience.com.

Executive summary

- Data published since 2017 show that global polar bear numbers have continued to increase slightly since 2005, despite the fact that summer sea ice in 2018 was again at a low level not expected until mid-century: the predicted 67% decline in polar bear numbers did not occur.
- Despite having to deal with the greatest change in sea ice habitat since 1979 of all Arctic regions, according to Norwegian biologists polar bears in the Svalbard area showed no negative impact from the low sea ice years of 2016 through 2018.
- Global sea ice extent was below average in March 2018, as it was in 2017, but this reduction in winter ice had no impact on polar bear health or survival, in part because most of the decline was in regions where polar bears don't live (like the Sea of Okhotsk and the Gulf of St. Lawrence).
- Unexpectedly, for the second year in a row, freeze-up of sea ice on Western Hudson Bay came earlier than the average date in the 1980s; no-one knows why.
- In Canada, where perhaps two-thirds of the world's polar bears live, the Committee on the Status of Endangered Wildlife (COSEWIC) decided in 2018 to continue to list the polar bear as a species of 'Special concern' rather than upgrade to 'Threatened.'
- Despite marked declines in summer sea ice, Chukchi Sea polar bears continue to thrive: reports from the first population-size estimate for the region, performed in 2016, show bears in the region are abundant (almost 3000 individuals), healthy and reproducing well.
- National Geographic received such a profound backlash from its widely viewed 'this is what climate change looks like' starving polar bear video, released in late 2017, that in 2018 it made a formal public apology for spreading misinformation.
- Contrary to concerns about threats to polar bears from proposed drilling for oil in the National Wildlife Refuge in Alaska, polar bear females are quite tolerant of disturbances, and oil companies have an excellent track record of dealing responsibly with polar bears.
- Polar bear attacks made headlines in 2018: two fatal attacks in Nunavut, Canada and a narrowly averted death-by-mauling in northern Svalbard caught the world by surprise.
- The territory of Nunavut, where most polar bears in Canada live, is now poised to make human safety their priority in managing growing populations of bears.

1 Introduction

The US Geological Survey estimated the global population of polar bears at 24,500 in 2005.⁶ In 2015, the IUCN Polar Bear Specialist Group estimated the population at 26,000 (range 22,000–31,000)⁷ but additional surveys published 2015–2017 brought the total to near 28,500.⁸ However, data published in 2018 brought that number to almost 29,500⁹ with a relatively wide margin of error. This is the highest global estimate since the bears were protected by international treaty in 1973.¹⁰ While potential measurement error means it can only be said that the global population has likely been stable since 2005 (but may have increased slightly), it is far from the precipitous decline polar bear experts expected given summer sea ice levels as low as they have been in recent years.¹¹

Between 2007 and 2015, summer sea ice on average dropped about 38% from 1979 levels, an abrupt decline to within measurement error of the reduced coverage expected to occur by mid-century (Figure 1).¹²

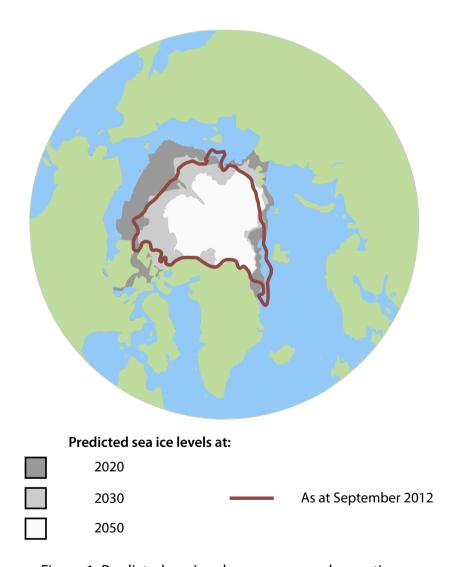


Figure 1: Predicted sea ice changes versus observations.

Sea ice predictions, based on 2004 data, ¹³ were used in 2007 to predict a 67% decline in global polar bear numbers. The red line indicates approximate situation as at 10 September 2012, an example of sea ice extent experienced since 2007. ¹⁴

Christine Hunter and colleagues¹⁵ proclaimed in 2007 that such reduced summer sea ice by 2050, if present for eight out of ten years (or 4 out of 5 years), would generate a massive drop in polar bear numbers: ten vulnerable subpopulations out of 19 would be extirpated, leaving fewer than 10,000 animals worldwide (a 67% decline). Even though summer sea ice from 2016–2018 has continued this pattern, recent research shows such a decline in polar bear abundance has not occurred. This indicates summer sea ice levels are not as critical to polar bear survival as USGS biologists assumed.¹⁶

Despite marked declines in summer sea ice, Chukchi Sea polar bears continue to thrive and reports from the first population size estimate for the region show bears in the region are abundant, healthy and reproducing well.¹⁷ Similarly, according to Jon Aars, a senior Norwegian biologist, polar bears in the Svalbard area show no impact of the particularly low sea ice years of 2016–2018.¹⁸

2 Conservation status

The International Union for the Conservation of Nature (IUCN), in their 2015 Red List assessment, again listed the polar bear as 'vulnerable' to extinction, just as it did in 2006. ¹⁹ Similarly, in 2016, the US Fish and Wildlife Service (USFWS) upheld its 2008 conclusion that polar bears were 'threatened' with extinction under the US Endangered Species Act (ESA). ²⁰ In both of these instances, polar bear conservation status is based on computer-modeled future declines predicted to exceed standard threshold levels (i.e. a population decline of 30% or more expected within three generations), not observed declines.

Polar bears currently have a relatively large population size and their historical range has not diminished due to habitat loss since 1979. If assessed on current observations, the polar bear would qualify for a status of 'Least Concern' by the IUCN Red List in 2015 (as they would have done in 2006) and the USFWS would not have included polar bears on the ESA list of threatened and endangered species in 2008. ²¹ Thus, concerns about the conservation status of polar bears are all about 'the potential response of the global population of polar bears to projected sea ice declines' 22, not their current population size.

The polar bear was the first species assessed by the IUCN and under the ESA to use predicted population declines based on climate models – although all other species (with only a few recent exceptions) are assessed based on population declines already observed. As a consequence, the public and the media often logically assume that polar bear numbers must be currently declining because they have been listed as 'threatened' or 'vulnerable': this would be true for all other species listed by the IUCN or under the ESA, with only a few exceptions. This confusion is understandable because it appears contradictory. But the peculiar way in which polar bear conservation status has been defined by these organizations means it is entirely correct to state that polar bears are currently thriving, and to insist that such a statement is not at odds with a conservation status based on possible *future* declines in population size.

Similarly, in 2018, COSEWIC – the Committee on the Status of Endangered Wildlife in Canada – decided to continue to list the polar bear as a species of 'Special Concern', as it has done since 1991, rather than upgrade the status to 'Threatened.' Since roughly two thirds of the world's thriving polar bear population lives in Canada, the recent COSEWIC decision means that most of the species is still managed with an overall attitude of cautious optimism. This is a refreshing spark of rationality in the world of polar bear conservation assessment.

3 Population size

Global

Despite the fact that one of the primary objectives of the PBSG, when appointed in 1973, was to generate a global population estimate,²⁴ this portion of their mandate has proven particularly difficult to attain. Despite more than 50 years of dedicated research, several subpopulations have never been comprehensively surveyed for population abundance (East Greenland, Arctic Basin, Laptev Sea) and several others have had only one survey conducted over that time period (Chukchi Sea, Kara Sea, Viscount Melville, Lancaster Sound, M'Clintock Channel, and Norwegian Bay).

In 1993, the PBSG estimated polar bear abundance as about 21,470–28,370 (rounded to 22,000–27,000 in 1997). This number was 'adjusted' to 21,000–25,000 in 2001 and 'further simplified' to 20,000–25,000 in 2005; the apparent decline since 1993 comes from the fact that some estimates used prior to 2001 were deemed to be not scientific enough and were dropped from the totals.²⁵ In contrast, in 2005 the US Geological Survey put the global population of polar bears at 24,500, a mid-point estimate used to support the US Fish and Wildlife Endangered Species Act listing in 2008.

In 2014, the PBSG mid-point estimate was listed as 'approximately 25,000' (no range given), which was still the figure listed on their website at 26 January 2019.²⁶ This is rather odd, since the 2015 IUCN Red List assessment, written by PBSG members, ²⁷ used a mid-point estimate of 26,000 (but not 26,500, the true mid-point of the stated 22,000–31,000 range, apparently due to potential estimate errors).

However, additional survey results published since the 2015 Red List assessment was prepared brought the mid-point total at 2015 to near 28,500, with a similar wide margin of error (see Section 4 for more detail). However, in 2018, new estimates for Southern Hudson Bay and the Chukchi Sea, completed in 2016, added about 1000 to that total. Moreover, surveys of the Gulf of Boothia, Viscount Melville, and M'Clintock Channel were completed by 2017 and although the results have not yet been published, their updated counts could put that global mid-point estimate above 30,000. While there is a wide margin of error attached to the most recent mid-point estimate of 29,500, this is a far cry from the 7,493 (6,660–8,325) bears we were assured would be all that would remain²⁸ given the sea ice levels that have prevailed since 2007.²⁹

Subpopulations by ecoregion

In 2007, the US Geological Survey defined four Arctic sea-ice 'ecoregions' as part of their current and future assessments of polar bear population size and health (Figure 2).

- The 'Seasonal' ecoregion represents all the subpopulation regions where sea ice melts completely during the summer, stranding polar bears onshore.
- The 'Divergent' ecoregion includes all subpopulation regions where sea ice recedes
 from the coast into the Arctic Basin during the summer, leaving bears the option of
 staying onshore or remaining with the sea ice.
- The 'Convergent' ecoregion is the subpopulation regions where ice formed elsewhere drifts towards shore all year long.
- The 'Archipelago' ecoregion represents those subpopulations in the Canadian Arctic archipelago.

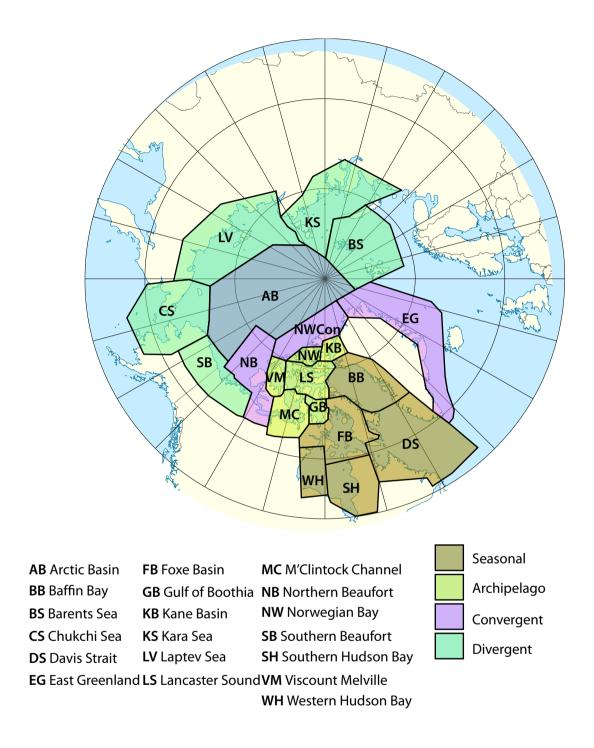


Figure 2: The four Arctic sea ice ecoregions.

The Arctic Basin (AB) is not considered to be a sea ice ecoregion. The Convergent region 'NWCon' (also known as 'Queen Elizabeth – Convergent') is not a recognized polar bear subpopulation.

Ecoregions now appear to have been accepted as a useful assessment methodology.³⁰ However, it is important to note that the inclusion of the Southern Beaufort (SB) in the 'Divergent' ecoregion is potentially misleading. Thick sea ice conditions occur in the SB every ten years or so, and persist for 2–3 years. They have a severe impact on polar bear health and survival, and thus population size. The most devastating and well-documented thick spring-ice events occurred in 1974–1976 and 2004–2006,³¹ with evidence of perhaps less severe events in the early 1960s, mid-1980s, early 1990s, and the mid-2010s.³² This makes the SB region almost unique, although something similar happens on a less regular basis off Greenland and in Hudson Bay due to thick ice and/or changes in snow depth over ice.³³ It might therefore be better thought of as an ecoregion of its own.

It should also be noted that Canada has recently changed the boundary between the Southern and Northern Beaufort regions. This step was meant to make management easier, but if the changes are adopted by the PBSG (and proceedings from their 2016 meeting indicated this has not yet been done),³⁴ accurately tracking long-term changes in population size and effects of thick spring ice events will become extremely difficult. Most of the population declines that occurred every ten years or so in the past were movements of bears away from thick ice areas,³⁵ rather than actual deaths and the boundary change means these movements will no longer happen within the SB but between SB and NB.

Baffin Bay - Seasonal

A comprehensive survey of Baffin Bay (BB) polar bears undertaken in $1993-1997^{36}$ generated an estimate of $2,074\pm226$. The government report for the latest survey, completed in 2013, confirmed what local Inuit and some biologists had been saying for years: contrary to the assertions of PBSG scientists, BB polar bear numbers have not declined since 1997 due to suspected over-hunting.³⁷ BB bear abundance in 2013 was found to be 'considerably larger' than the previous estimate, but the authors assert that differences in sampling design preclude direct comparison between the two. Still, the polar bear subpopulation estimate at 2013 for BB was $2,826\pm767$ (95% CI = 2,059-3,593), a 36% increase over 1997 (2,074; 95% CI = 1,553-2,595). While all other metrics of life history and habitat were subject to statistical significance testing, ³⁸ the abundance estimate was not, because of the claimed methodological issues (a position refuted by Mitchell Taylor, the author of the 1997 report). ³⁹

Davis Strait - Seasonal

The Davis Strait (DS) subpopulation include those bears that visit Newfoundland and southern Labrador in the spring. The first population count was completed in the late 1970s, and generated a figure of 726 bears. That figure has been subject to repeated post-hoc adjustments. The first was upwards, to 900.⁴⁰ That estimate was then subjectively increased by the PBSG to 1,400 bears and then, at the turn of the millennium, to 1,650 (without additional field surveys) to account for certain biases and assumptions in the original estimate as well as more sightings of bears and an increase in their harp seal prey.⁴¹ A comprehensive survey completed in 2007 generated a new estimate of 2,158 (range 1,833–2,542), a substantial increase over the previous estimates.⁴²

The density of Davis Strait bears in 2007 (5.1 bears/1,000 km²) was found to be higher than other seasonal sea-ice subpopulations, such as the one in Hudson Bay. Rode and colleagues recorded a slight decline in body condition of DS polar bears between 1977 and

2010 but there was no indication this had affected survival or reproduction.⁴³ By 2012, the harp seal population had grown even further,⁴⁴ providing the potential for a further increase in polar bear numbers and this is probably reflected in the 2018 Environment Canada status assessment as 'likely increasing'.⁴⁵ As a consequence, it is highly likely that the actual population size at 2018 (eleven years after the last survey) is well above 2,500.

Foxe Basin - Seasonal

The first survey of Foxe Basin (FB) bears, conducted in 1994, generated an estimate of 2,197 bears (1,677–2,717), but in 2004 this was adjusted by the PBSG to 2,300 bears (1,780–2,820). ⁴⁶ An aerial survey in 2009–2010 generated an estimate of around 2,580 bears, the first aerial surveys performed in Canada after mark-recapture studies were effectively banned by the Nunavut government. ⁴⁷ While the two methods (aerial survey and mark-recapture) are not directly comparable, the population was considered stable by Environment Canada and the PBSG in 2014, and there is no recent evidence to conclude this is not still the case. ⁴⁸

Western Hudson Bay - Seasonal

The first comprehensive survey of Western Hudson Bay (WH) for the period 1978–1992 generated a population estimate of 1,000±51, which was adjusted by the PBSG in 1993 to 1,200 to account for areas not surveyed. Regehr and colleagues estimated the abundance in 2004 as 935 (range 794–1,076), a statistically significant decline of 22% from the 1987 count of bears in the same core area of 1,194 (range 1,020–1,368). This result was used as persuasive evidence that polar bears should be listed as 'vulnerable' and 'threatened' (by the IUCN Red List in 2006, and the US Fish and Wildlife Service in 2008, respectively). A mark-recapture study in 2011, again of the core region only because this was assumed to include all WH bears, generated an estimate of 806 (653–984) that looked like a further decline. But the same year, an aerial survey that encompassed the entire subpopulation area generated an estimate of 1,030 (range 754–1,406). This estimate of 1,030 was still the figure used by the PBSG in 2016 and 2017, which considered this subpopulation 'stable.' Another aerial survey in 2016 generated an estimate of 842 (range 562–1,121).

However, because the 2011 and 2016 WH aerial surveys used rather different methods and covered different portions of the region, the authors of the 2016 report emphasized that only two estimates can be reliably compared: for 2011, the estimate of 949 (range 618–1280) and for 2016, the estimate of 842 (range 562-1121). The slight decline between 2011 and 2016 of 11% was not statistically significant. 53 Therefore, it is not scientifically supportable to suggest that the estimate for 2016 of 842 bears is different from the 2011 estimate of 1,030 bears. Moreover, neither of these estimates is statistically different from the estimate of 935 calculated in 2004, which means there is no justification for suggesting the WH population has declined since 2004. Claims by polar bear specialists that the body mass of females, survival rates of cubs, and the frequency of triplet litters have all declined since 2004 due to sea ice changes have not been substantiated because no data of this nature have been published.⁵⁴ In a late 2018 interview with UK journalist David Rose, WH polar bear researcher Andrew Derocher would only concede that there has been 'a recent period of stability'. 55 But WH polar bears may be doing even better than just holding their own: the Nunavut Government insisted in late 2018 that several indicators point to the conclusion that the WH population has increased in size.⁵⁶

Southern Hudson Bay - Seasonal

The first population size assessment for Southern Hudson Bay (SH) was made during 1984– 1986, and generated an estimate of 763±323 bears.⁵⁷ Some adjustments, re-analyses and new surveys indicated that by 2005 the subpopulation had been stable since the mid-1980s at about 1000 animals.⁵⁸ A subsequent aerial survey in 2011–2012 generated an estimate of 943 bears (range 658–1350), a non-significant change from 2005 that further demonstrated that the body condition of SH bears had changed very little since the 1980s.⁵⁹ The small decline in body condition index found by SH researchers (no raw data provided) correlated only with very late freeze-up dates. Results of a more recent aerial survey, completed in 2016, showed a 17% decline in population size, from 943 to 780 (range 590-1029), which was not statistically significant. 60 However, something called a 'Monte Carlo simulation' (a technique never used before in polar bear population size estimates, as far as can be determined) was applied 'to better inform managers about the status of the subpopulation' and since this test determined that the decline could be real, the authors reported an actual drop in abundance for the first time in SH. However, Martyn Obbard and colleagues also conceded that the decline in the percentage of yearling cubs they documented (from 12% in 2011 to 5% in 2016), which indicated low survival of cubs born in 2015, did not correlate with adverse fall or summer sea ice conditions because freeze-up was relatively early in 2015 and breakup was relatively late. They offered no alternative explanation for the poor survival of yearlings, which they noted was similar to that seen for Western Hudson Bay bears the same vear. Furthermore, in contrast to their 2011/2012 survey, no additional information has yet been forthcoming on the body condition of bears they documented in 2016, nor have they reported sea ice conditions up to 2016.

Barents Sea – Divergent

The first count of Barents Sea (BS) polar bears was undertaken in August 2004 using a combination of mark-recapture and aerial survey over both Norwegian and Russian territories. This survey generated an initial estimate of 2,997, which was later amended to 2,650 (range 1900–3600) for the entire region.⁶¹ Researchers found 2.87 times as many bears in the Russian sector of the Barents Sea as in the Norwegian sector in 2004.⁶² In August 2015, a planned recount of the entire subpopulation had to be restricted to the Norwegian sector because Russian authorities refused to issue the necessary permits. However, while the published paper that reported the results of the Svalbard survey confirmed that a 42% increase in abundance had occurred (from 685 bears in 2004 to 973 bears in 2015), due to the large uncertainty (broad error ranges) in the estimates involved, that 42% increase was not statistically significant.⁶³ Authors Jon Aars and colleagues had this to say about the Svalbard survey:

There is no evidence that the fast reduction of sea-ice habitat in the area has yet led to a reduction in population size. The carrying capacity is likely reduced significantly, but recovery from earlier depletion up to 1973 may still be ongoing.⁶⁴

The same authors also concluded that only a few hundred bears now use Svalbard routinely as a denning area or summer refuge, and that most individuals seen around the area live in the pack ice offshore. This confirmed their previous finding that most Barents Sea polar bears live in the Russian sector of the region, around the archipelago of Franz Josef Land.⁶⁵

Zoologist Susan Crockford pointed out in 2017⁶⁶ that if the results of the 2015 survey were extrapolated to the entire region using the ratio for the Russian and Norwegian sectors taken from the 2004 survey, the 2015 population size for the Barents Sea would likely be about 3,749 (an increase of about 1,109 bears). This extrapolated size increase might not be statistically significant but it accounts for the high probability that the polar bear population in the Russian sector increased between 2004 and 2015 by at least as much as the Norwegian sector (and perhaps by even more, because sea-ice conditions there have been less seasonally volatile).⁶⁷ However, the researchers who undertook the 2015 Svalbard survey did not extrapolate their estimate to the entire region. Even more oddly, both the 2017 online PBSG subpopulation description and the proceedings document from the 2016 PBSG meeting failed to even mention the 2015 Svalbard survey.⁶⁸ As a consequence, the official BS population size remains at 2,650 (range 1900–3600), which is now seriously out of date.⁶⁹

Kara Sea – Divergent

A first-ever Kara Sea (KS) population estimate, completed in late 2014, potentially added another 3,200 or so bears to the global total.⁷⁰ This estimate (range 2,700–3,500), derived by Russian biologists from ship counts, was added to the official global count published in 2015 by the IUCN Red List.⁷¹ An earlier estimate of about 2,000 bears at 2005 was used by American biologists to support the 2008 ESA status assessment, but this was an unofficial figure that does not appear in any document.⁷² However, if it was accurate at the time, it may indicate a population increase has taken place. Despite this, the PBSG in 2016 and 2017 still listed the Kara Sea status as 'unknown' and did not mention the 2014 Russian estimate.⁷³

Laptev Sea – Divergent

The Laptev Sea (LV) was given a population size of about 1,000 (range 800–1,200) based on den counts between the 1960s and 1980s.⁷⁴ The PBSG included this estimate in its 2005 assessment,⁷⁵ but the LV status was changed to 'data deficient' in 2013 and 'unknown' in 2014 due to the estimate being out of date.⁷⁶ 'Unknown' was also the LV status issued by the PBSG in 2016 and 2017.⁷⁷ In contrast, the 2015 IUCN Red List assessment required population size numbers for its models projecting future status and it used an estimate of 1,000 for LV.⁷⁸ However, there has not been legal hunting in the region since 1957, and sea ice declines in all seasons have been less than in the neighbouring Kara and Barents Seas,⁷⁹ which suggests the population size for LV is almost certainly three or more times as large as the estimate used for the latest Red List assessment.

Chukchi Sea – Divergent

An existing Russian estimate of 3,000–5,000 bears for the Chukchi Sea (CS) subpopulation, based on den counts and estimated numbers of females in the population, became 2,000–5,000 in the 1993 PBSG report and 2,000 in the 2005 report.⁸⁰ Considered 'declining' by the PBSG in 2009, based on existing and projected sea ice losses,⁸¹ that changed to 'data deficient' in 2013 and 'unknown' in 2014–2017.⁸² However, because a number was required for predictive models, the long out-of-date estimate of 2,000 was used for the 2015 Red List assessment.⁸³

However, a capture-recapture survey was conducted by US researchers over a small portion of the sea ice west of Alaska from 2008–2016 (during mid-March to early May). The

numbers of bears captured - 166 males and 135 females - were then extrapolated to provide a population estimate for the whole.⁸⁴ Even though the critical Wrangel Island denning region was not surveyed for the study, litter sizes of family groups found on the sea ice off Alaska were in spring found to be much higher than average for both cubs-of-the year (2.18) and yearling cubs (1.61). These large litter sizes were seemingly driven by an incidence of triplet litters (3/39 of yearling litters or 7.7%)⁸⁵ formerly seen only in Western and Southern Hudson Bay in the 1970s and 1980s.86 This 2016 estimate supports evidence reported up to 2016 that suggested CS bears were in good condition and reproducing well.⁸⁷ For example, research conducted from 2008–2011 showed that CS polar bears were doing better than they were in the 1980s, and body condition was better than any other subpopulation except the bears of Foxe Basin (who were doing exceptionally well). It was also reported that bears spending the summer on Wrangel Island, the region's main terrestrial denning area, had increased dramatically, from about 200-300 individuals in 2012 and 2013 to 589 in the fall of 2017,88 although about 550-600 were counted in 2007.89 All indicators suggest the CS subpopulation is productive and healthy despite recent changes in summer sea ice, and poaching is no longer considered an issue. 90 Even though the Bering Sea is considered part of the range for CS bears, few individuals venture further south than St. Lawrence Island while hunting for seals in winter and early spring.⁹¹

Southern Beaufort Sea - Divergent

As noted above, although officially categorised as a subpopulation in the Divergent ecoregion, there are good reasons to believe that the sea ice conditions in the Southern Beaufort Sea (SB) are unique.

The first survey of the region took place in 1986, and generated an estimate of about 1,800 individuals. The survey attempted to take into account known movements of bears to and from the Chukchi Sea to the west and the Northern Beaufort Sea to the east. ⁹² Such movements were what prompted a change in the SB/NB boundary in 2014 by Canadian wildlife managers; a similar change in the western boundary (near Barrow, Alaska) has been discussed but not implemented. ⁹³ Mark-recapture studies in 2001–2006 generated a statistically insignificant decline, to about 1,526 bears (range 1,211–1,841), which was subsequently blamed on reduced summer ice. ⁹⁴ However, it was clear from other studies that a series of thick spring sea ice episodes from 2004–2006, as severe as had occurred in 1974–1976, was ultimately responsible for the poor survival of cubs, reduced body condition of adults and subadults, increased spring fasting, and the reduced abundance of ringed seals. ⁹⁵

Additional survey data from 2007–2010, analyzed using a totally new method, showed that survival picked up in 2007 (just as summer sea ice hit a record low) and increased through 2009, resulting in a revised estimate of 907 (range 548–1270) in 2010, a statistically significant decline of roughly 25–50% (often wrongly cited as '40%') over the 1980s count. ⁹⁶ The PBSG point out in their 2016 meeting proceedings and their online summary (updated in 2017) that the latest survey may not have sampled the entire geographic range adequately, and that this may have negatively skewed the 2010 population estimate: they did not, however, make an adjustment to the population estimate as they had previously done for other subpopulations when such problems with estimates later became evident (e.g. Davis Strait). ⁹⁷ According to a set of interviews, many Inuit in the Canadian portion of the region feel that polar bear numbers have been stable within living memory. ⁹⁸

Northern Beaufort Sea - Convergent

The last population count for the Northern Beaufort Sea (NB) was made in 2006, generating an estimate of 980 (range 825–1,135). ⁹⁹ The population appeared to have been relatively stable over the previous three decades, but this estimate is now more than ten years out of date. The boundary with Southern Beaufort has been moved east, to near Tuktoyaktuk, for Canadian management purposes, a change provisionally accepted by the IUCN PBSG in 2017. ¹⁰⁰ Updated maps from Environment Canada now incorporate this boundary change. ¹⁰¹

East Greenland – Convergent

Although there has been no comprehensive survey of the East Greenland (EG) subpopulation, in 2001 the PBSG gave it an estimate of 2,000 bears (in part based on harvest records that indicated a fairly substantial population must exist). However, in 2013 the group credited the region with only about 650 bears, with no reason given for the change in opinion, and by 2014, EG numbers were simply said to be 'very low.' It is simply not true that the PBSG has never provided an estimate for EG, as they now claim on their website. In fact, the 2001 estimate of 2,000 bears was considered adequate for the 2015 IUCN Red List assessment. The first comprehensive population survey should be completed by 2022. The ditional ecological knowledge (TEK) gathered from hunters in northeast Greenland in 2014 and 2015 suggested an increase in numbers of bears coming into communities compared to the 1990s, the local hunters' association said that there are more healthy bears causing trouble in the area because abundant seals have meant abundant bears.

Arctic Basin - a designated subpopulation but not an ecoregion

In the original classification of the sea-ice ecoregions, a narrow portion of the Arctic Basin (AB) north of Greenland and Ellesmere Island were called 'Queen Elizabeth – Convergent' and the later, 'Northwest – Convergent' (NWCon; Figure 2), but that nomenclature now seems to have been abandoned, probably because it is not a distinct subpopulation region for polar bears. The PBSG treats the Arctic Basin as a 'catch-all' region because it contains bears moving between regions and those from peripheral seas (such as the Southern Beaufort and Barents) who use it as a summer refuge during the ice-free season. Both single bears and family groups have been seen feeding on ringed seals during the summer, and both ringed seals and their fish prey have been documented as being present. The Arctic Basin is given a population size estimate of zero but there is some evidence that the productivity in some areas of this region is higher than previously assumed and it is thus possible that a small number of polar bears may live there year-round.

Kane Basin – Archipelago

A 2013 survey of Kane Basin (KB) polar bears confirmed what local Inuit and some biologists have been saying for years: that contrary to the assertions of PBSG scientists, KB polar bear numbers have not been declining. ¹¹² Until recently, the KB polar bear subpopulation, located between north-west Greenland and Ellesmere Island, was assessed with confidence by the PBSG to be declining due to suspected over-hunting. In 2014, Environment Canada's assessments were 'data deficient' for the area. But the 2013 survey generated an estimate

of 357 (range 221–493), a 118% increase over the 1997 estimate of 164 (range 94–234) and a 59% increase over the estimate recalculated in 2016 as 224 (range 145–303), indicating a 'stable to increasing' population. However, the survey authors expressed concerns with sampling methodology and differences in the areas surveyed, and suggested 'some caution in interpretation of population growth' was necessary. While all other metrics of life history and habitat were subject to statistical significance testing, the authors did not state conclusively whether the 59% increase was statistically significant or not. However, the PBSG assessment for 2017 concluded that the population has indeed increased.

M'Clintock Channel - Archipelago

The first population size estimate generated for M'Clintock Channel (MC) was about 900 bears in the mid-1970s and a mark-recapture study in 2000 generated an estimate of 284 ± 59 bears, a significant decline blamed on over-hunting. Hunting was subsequently halted then resumed at a much-reduced level, after which the population was presumed to be increasing. Results of a three-year genetic mark-recapture study that began in 2014 have not yet been made available. 117

Viscount Melville - Archipelago

The first survey to determine the population size of the Viscount Melville (VM) subpopulation was completed in 1992 and generated an estimate of $161\pm40.^{118}$ This estimate is now 25 years old; while a new genetic mark-recapture survey was completed in 2014, the results had still not been made public by the end of 2018. 119

Gulf of Boothia – Archipelago

The Gulf of Boothia (GB) is in the middle of the Canadian Arctic. In terms of geographic area, it is one of the smallest of all 19 subpopulations worldwide: at only 170,000 km²; only the Norwegian Bay and Kane Basin regions are smaller, at 150,000 and 155,000 km² respectively. The first population survey was done in 1986 and generated an estimate of about 900 bears. This was updated in 2000 with an estimate of 1,592±361 bears, a significant increase. The new density was calculated as 18.3 bears per 1000 km², well above the 5.1 bears per 1000 km² found in Davis Strait, the 1.9 bears per 1000 km² in M'Clintock Channel, and the 6.5 bears per 1000 km² found in the Northern Beaufort Sea. A new estimate for the area has been completed based on genetic mark-recapture but, as of the end of 2018, the results have not been made public. However, the last preliminary report stated that 'polar bears remain relatively abundant and in good condition.'

Lancaster Sound – Archipelago

The Lancaster Sound (LS) subpopulation, in the middle of the Canadian Arctic archipelago, has one of the highest population counts of polar bears anywhere, although it is one of the smaller regions. The latest population surveys in LS were conducted from 1995 to 1997, and in 1998 an estimate of 2,541±391 bears was generated, a significant increase over the previous estimate (from 1977) of 1,675 bears. 124 The eastern portion of LS is generally clear of ice by late summer (hence the Northwest Passage) but the western third of the region not only retains pack ice later in the season, but some multiyear ice remains throughout the year.

The proximity of LS to Baffin Bay and the eastern Northwest Passage undoubtedly exposed polar bears there to hunting by European whalers during the 1800s and early 1900s, ¹²⁵ but the population appears to have recovered since then. In 2017, the PBSG considered the population to be stable, although the 1997 estimate is now seriously out of date. ¹²⁶

Norwegian Bay - Archipelago

The last population count for Norwegian Bay (NB) was done in 1993–1997 in conjunction with the Lancaster Sound survey and generated a population estimate of 203±44.¹²⁷ That figure is now well out of date.¹²⁸ Several studies suggest this may be a genetically distinct subpopulation.¹²⁹ Norwegian Bay is either part of, or adjacent to, what has been called the 'Last Ice': a refugium of sea ice over shallow continental shelf waters expected to remain even if summer sea ice drops to near-zero levels (<1 million km2), depending on the model used.¹³⁰

4 Population trends

In 2018, the Government of Canada published a global polar bear population status and trend map, based primarily on IUCN PBSG data (Figure 3),¹³¹ which showed the following classification totals:

- three 'likely declined'
- · two 'increased' or 'likely increased'
- three 'stable' or 'likely stable'
- · eleven 'data deficient'

New population surveys since then would likely change the classification for the Chukchi, Barents, and Kara Seas from data deficient to at least 'likely stable.' However, as noted in Section 3, the PBSG has so far refused to acknowledge either the Kara Sea or Barents Sea survey results in their status tables and the CS estimate was not available at the time the Canadian status table was published. In addition, given conditions over the last two decades, it is highly likely that bear numbers in the Laptev Sea (once estimated at 1,000) and in East Greenland (previously estimated at 2,000) have also increased or at least remained stable.

Inexplicably, Western Hudson Bay and Southern Hudson Bay both were considered to be 'likely declined' even though (as noted in Section 3), neither registered statistically significant declines at their most recent counts: both should have been considered 'stable.' Also, only the Southern Beaufort (SB, Divergent sea ice ecoregion) registered a statistically significant decline at its last population count, but, as noted above, this region has special circumstances that make it an outlier: and the proximate cause of the apparent decline was thick sea ice, which temporarily drove seals and therefore bears out of the region. A more realistic assessment of the SB nine years after the last population survey would therefore be 'likely stable.'

Although the PBSG listed population trends in their population status table in 2014 (when they considered four populations to be declining), by early 2017 they no longer included this hitherto important metric. Since no rationale for the removal of the trends assessment has been given, the PBSG appears to be exhibiting a reluctance to declare that stable or increasing polar bear populations are now the norm across the Arctic.

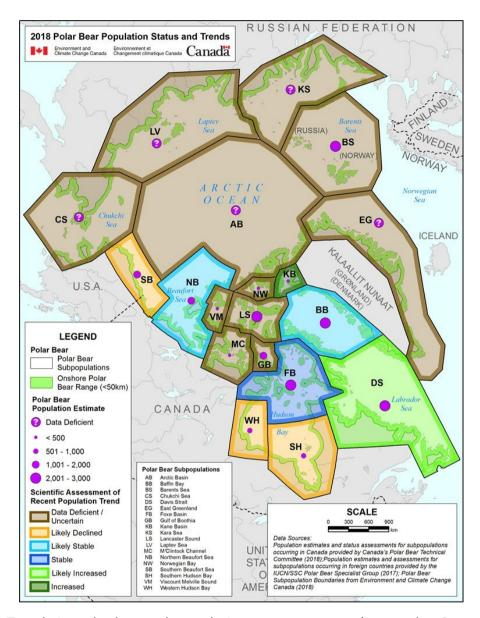


Figure 3: Trends in polar bear subpopulations at 2018, according to the Government of Canada.

The Canadian government considers the polar bear a species of 'Special Concern.' Note KB is 'increased,' which is difficult to discern from 'data deficient' because of the color scheme chosen. The 'likely declined' status for WH and SH is not supported by statistically significant population declines.

Accordingly, Figure 4 shows a more realistic representation of current polar bear population trends, which gives the following classification totals as changed from 2017: ¹³⁴

- 2 increased or likely increased [KB, DS]
- 3 stable or likely stable [WH, SH, AB]
- 14 presumed stable or increasing [EG, LV, VM, NB, GB, MC, LS, BB, BS, KS, CS, SB, NB, FB].

The problem of statistical confidence

Virtually all recent population size estimates for polar bear subpopulations have such wide margins of error (statistical confidence intervals) that even quite large changes in size are unlikely to be statistically significant. For example, in its most recent population count in 2015, the Svalbard portion of the Barents Sea saw an increase of 42%, but this was not statistically significant. The authors, Jon Aars and colleagues, could conclude only that recent large declines in sea ice habitat in the Svalbard area had not yet led to a reduction in population size and that recovery from previous overhunting might still be ongoing.

In addition, differences in survey methodology used to arrive at particular subpopulation estimates have led to numbers that are not considered comparable, so a trend cannot be established. Such problems have recently been claimed for the 2012–2013 estimate for Baffin Bay bears compared to one conducted in 1997, even though the more recent estimate was 36% larger. Similarly, the most recent Western Hudson Bay surveys conducted in 2016 generated estimates 33% smaller than the estimate for 1987, but differences in methodology and areas surveyed mean the two figures cannot be used to derive a trend. Two estimates for WH were generated that could be compared between 2004 and 2016, and these were found to have a statistically insignificant decline of about 11%.

In short, changes in survey methods and/or mathematical formulae used to derive population estimates over time have generally increased statistical confidence intervals to such an extent that a decline or increase in abundance would likely need to be 50% or more to be considered a real and valid change. This means that the ESA and Red List definitions of 'threatened' with or 'vulnerable' to extinction – based as they are on the likelihood of a population decline of 30% or more over the next three generations ¹³⁸ – are using a mathematical threshold that is very likely statistically invalid for polar bears. ¹³⁹ The IUCN Red List assessment for 2015 apparently dealt with this issue by concluding that there was a reduced probability (only 70%) that a decline of 30% or more would occur by 2050, which is a rarely discussed but significant caveat to their prediction. ¹⁴⁰

I have dealt with this issue in this report by replacing old subpopulation sizes with new ones generated since the 2015 Red List assessment was published (for Barents Sea, Baffin Bay, Kane Basin, Western Hudson Bay),¹⁴¹ but acknowledge that the margin of error remains large and note the apparent increase in global population size is likely not statistically significant. The rationale for this approach is to emphasize that the anticipated decline in global numbers since 2005 has not taken place.

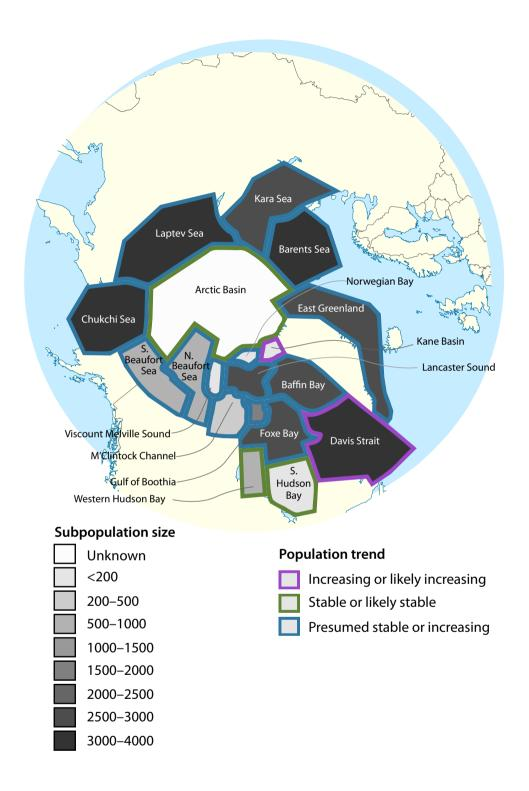


Figure 4: Trends in polar bear subpopulations at 2018.

Number of bears per subpopulation. Former 'data deficient' regions are marked 'likely stable or increasing' to reflect current research on studied populations.

5 Habitat status

Global sea ice

Summer sea ice (at September) has declined markedly since 1979, especially since 2007, but winter ice levels (at March) have declined very little (Figure 5). March extent in 2018 (when atmospheric CO2 levels were 410 ppm) was virtually identical to 2006 (when CO2 was 380 ppm).¹⁴² There has been no research done on what effects, if any, the slight decline

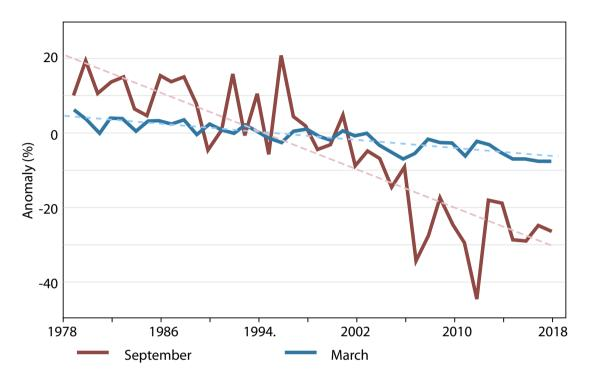


Figure 5: Sea ice extents, 1979–2018.

Anomalies against mean for 1981–2010. From NOAA's Arctic Report Card 2018. A recent paper tracking sea ice levels back to 1850 shows a similar pattern. P

in winter ice extent has had on polar bears overall, but a cursory examination suggests that since 1979 there has been enough sea ice in winter to meet the needs of polar bears and their prey. In part, this is because most of the change in winter ice extent has occurred in the Sea of Okhotsk and the Gulf of St. Lawrence (where polar bears do not live) as well as in the southern Bering and southern Labrador Seas (where few polar bears venture in winter and early spring). This was especially relevant in 2018 for the Bering Sea because of reports that the low extent of winter ice cover had broken historic records. However, Bering Sea ice has been extraordinarily variable since 1979, and in 2012 reached by far the highest level since 1979 and broke the record at the other end of the range.

As far as is known, record low extents of sea ice in March 2015, 2017 and 2018, ¹⁴⁸ which were so similar to 2006, had no impact on polar bear health or survival (Figure 6a). For example, adult male bears captured around Svalbard, Norway showed no statistically significant change in condition from 2015 through 2018, compared to those captured since 1993. ¹⁴⁹ High temperatures recorded at the northern tip of Greenland for a few days in February, 2018 ultimately did not impact local sea ice extent to any significant degree, although the media gave the phenomenon an abundance of attention. ¹⁵⁰

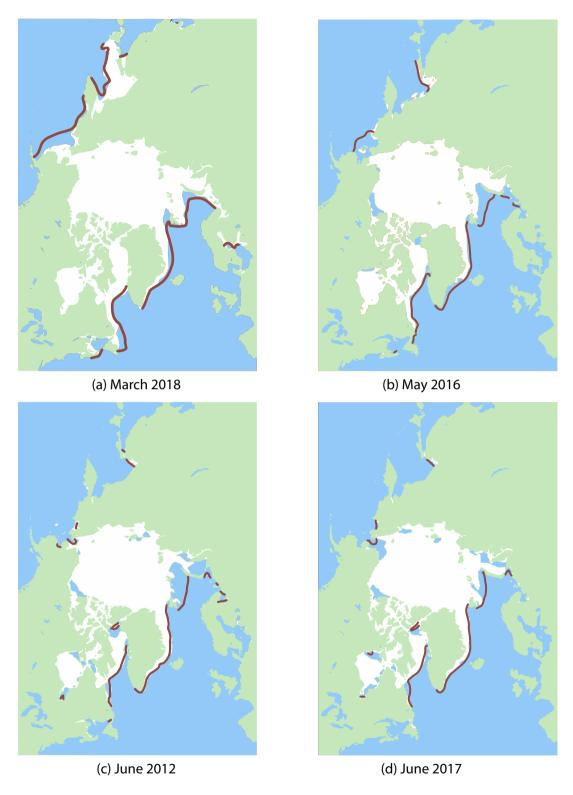


Figure 6: Average sea ice extents.

The red lines indicate the median extent. Courtesy US National Snow and Ice Data Center.

The most pessimistic predictions of March sea ice extent at the end of the 21st century is about 12.0m km², equal to the average extent of ice for May 2018 and May 2016 (Figure 6b).¹⁵¹ Polar bears and their prey could survive without a precipitous decline in population size if March sea ice dropped this low, even before 2100, because there would be enough ice in all regions where these animals reside to meet their minimum spring requirements.

Sea ice extent in June has declined, on average, from just over 12m km² in the 1980s to just over 11m km² from 2004–2018. By late May to early June, there is therefore lots of sea ice throughout the Arctic to act as a feeding platform for polar bears (Figure 6c, d). However, the young seals that form the bulk of polar bear diets in spring take to the water to feed and are no longer available on the ice, leaving only predator-savvy adults and subadults hauled out as potential prey. This means few seals are actually caught and consumed by polar bears after about mid-June in Seasonal and Divergent sea ice ecoregions, or by mid-July in Convergent and Archipelago regions (see Section 6).

Sea ice thickness has declined in some regions of the Arctic but, by and large, this has been a net benefit for polar bears and their prey, whose preferred habitat is first-year ice less than two metres thick.¹⁵⁴ For example, during the 1980s, sea ice in Kane Basin, west of Northern Greenland, was predominantly multi-year ice, even in summer, and this poor seal habitat supported few polar bears. But now that the ice is mostly seasonal first-year ice, the population of bears has grown remarkably.¹⁵⁵

In contrast, a 2016 report of Southern Beaufort Sea bears having difficulty finding prey in 2014–2016¹⁵⁶ indicated that the thick ice events that have impacted the region every ten years or so since the 1960s have continued despite reduced summer sea ice, although authors Anthony Pagano and colleagues did not draw that conclusion.¹⁵⁷ The scientific literature has many papers and reports that show what past episodes of thick spring sea ice have done to polar bears, ringed seals, and bearded seals that live in the Southern Beaufort Sea.¹⁵⁸ The Pagano study is evidence that the phenomenon occurred again in 2014–2016, right on schedule, ten years after the 2004–2006 episodes, although researchers and the media¹⁵⁹ blamed the effects on reduced summer sea ice.¹⁶⁰ The devastating effects that heavy ice cover has had on polar bears in the Beaufort Sea has been documented for 1974–1976, 1984–1986, and 2004–2006, with similar events inferred from anecdotal information for 1964 and 1992.¹⁶¹ Susan Crockford argued a few years ago that Arctic sea ice is not the stable habitat that polar bear experts currently assume, ¹⁶² which means that population numbers in some regions will vary naturally in response. This was a conclusion reached by polar bear specialist lan Stirling in 1982, and warrants repeating here:

Until recently, management of marine mammals in the Canadian Arctic, to the extent that they are managed at all, seems to have been based on the assumption that ecological conditions show little variability. Thus, once populations are counted or quotas are established, little change in population management takes place for long periods. The results of this study have clearly shown that ice conditions in the eastern Beaufort Sea can be highly variable, can influence other ecological parameters, and can cause changes in the distribution and abundance of ringed and bearded seals. We expect that similar variability will be documented in other areas of the Arctic when comparable studies have been completed.

What this means in terms of environmental assessment is that, because conditions are so variable, the consequences of possible man-made detrimental effects will vary depending on the status of the seal populations at the time. ¹⁶³

While polar bear specialists have for years insisted that polar bears prefer sea ice of 50% or

more over continental shelves, regardless of season, recent research has shown bears utilize sea ice during the melt season that is well below this threshold. In the Southern Beaufort Sea and Western Hudson Bay, bears were found to use ice of 0–20% concentration; in some cases SB bears were tracked to areas registered by satellites as open water.¹⁶⁴

Sea ice varies between seasons, of course, but it is often highly variable from year to year within a sea ice ecoregion and across the Arctic as a whole. Over longer periods (decades, centuries, millennia), Arctic sea ice has also been quite variable, at times more extensive than today and at others, less extensive.¹⁶⁵ For example, the abrupt decline in sea ice extent that came at the end of the Younger Dryas cold period (ca. 10,000–12,500 years ago), especially in the Eastern Arctic, where ice had extended into the North and Baltic Seas in summer, meant an abrupt contraction of range: most of the polar bear fossils of the Younger Dryas come from Denmark, southern Sweden and southern and western Norway.¹⁶⁶ The Younger Dryas ended abruptly, perhaps as a result of a comet strike,¹⁶⁷ over a 40-year period; the change took place in a series of steps of about five years' duration each.¹⁶⁸ Polar bears and their prey species (such as ringed and bearded seals, walrus, beluga, and narwhal) have survived these and other changes with no apparent negative effects.¹⁶⁹ Their inherent flexibility in dealing with changing ice conditions past and present mean that evolutionary adaptation, as it is usually defined, has not been necessary.

Sea ice loss by subpopulation

Eric Regehr and colleagues¹⁷⁰ provide details of the amount of sea ice loss (number of days with ice cover of >15% concentration) per year for the period 1979–2014 per polar bear subpopulation. This metric varied from a high of 4.11 days per year in the Barents Sea to a low of 0.68 in the southern-most region, Southern Hudson Bay. Most subpopulations have lost about one day per year since 1979, although a few have lost somewhat more or less.¹⁷¹ Surprisingly, as Table 1 shows, despite having the greatest loss of ice since 1979, polar bear numbers in the Barents Sea in 2015 had grown over counts made in 2004, and bear numbers in Southern Hudson Bay, with the least amount of ice loss, have remained stable since the 1980s.¹⁷²

Freeze-up and breakup date changes for Hudson Bay

Contrary to predictions, freeze-up for Hudson Bay came as early in 2017 and 2018 as it did in the 1980s, although this information has not yet been incorporated into the scientific literature.¹⁷³ This allowed most WH and SH polar bears to resume seal hunting four weeks earlier than 2016 (when freeze-up was quite late). Although year-to-year variability is quite normal for Hudson Bay, a return to 1980s-like freeze-up dates two years in a row was not only unexpected but could not be explained by an external forcing, such as the June 1991 volcanic eruption of Mount Pinatubo that seemed to cause a later-than-average breakup in 1992 and earlier-than-usual freeze-ups in 1991 and 1993.¹⁷⁴ In fact, polar bear specialists have implied natural variation was to blame for these two very early freeze-up dates in a row for WH.¹⁷⁵

WH bears leave the shore within about two days of sea ice concentration reaching 10% along the shore, although SH bears leave when it reaches about 5%. ¹⁷⁶ In other words, the bears leave shore as soon as they possibly can. In 2017, there was enough ice by 8 November for many bears to leave shore and by 10 November most bears were on their way; in 2018,

Table 1: Sea ice loss per subpopulation.

Subpopulation by sea ice ecoregion	Days lost per year (1979–2014)	
Seasonal		
Baffin Bay	1.27	
Davis Strait	1.71	
Foxe Basin	1.15	
Western Hudson Bay	0.86	
Southern Hudson Bay	0.68	
Divergent		
Barents Sea	4.11	
Kara Sea	1.70	
Laptev Sea	1.35	
Chukchi Sea	0.90	
Southern Beaufort Sea	1.75	
Convergent		
East Greenland	1.07	
Northern Beaufort Sea	0.93	
Archipelago		
Kane Basin	1.44	
McClintock Channel	1.12	
Viscount Melville	1.26	
Gulf of Bothia	1.88	
Lancaster Sound	1.08	
Norwegian Bay	0.73	

Change in number of days with ice cover of >15% concentration per year. From Regehr and colleagues (2016). Lowest and highest values in bold.

these same thresholds were reached on 12–14 November.¹⁷⁷ According to data for 1979–2015, in the 1980s the mean date that bears left the ice at freeze-up (10% sea ice coverage in WH) was 16 November ±5 days, while in recent years (2004–2008) the mean date of leaving was 24 November ±8 days, a difference of 8 days.¹⁷⁸ This also means that a freeze-up date of 10–12 November for 2017 and 12–14 November for 2018 were two of the earliest freeze-up dates since 1979 (the earliest being 6 November in 1991 and 1993), yet conservation organization *Polar Bears International* implied in their website report that freeze-up did not occur in 2018 until the 20th of November, even though the Churchill *Polar Bear Alert Program* reported that they released all bears in holding on the 13th November and remarked on the very early date of freeze-up.¹⁷⁹ Oddly, despite the early freeze-up, the number of 'problem bear' incidents reported by the Churchill *Alert* program was 251 in 2018, substantially more than the 148 reported in 2017 (but less than the 386 in 2016, when ice breakup was very late).¹⁸⁰

Despite the overall drop in ice-covered days since 1979 there has been no statistically significant change in either breakup or freeze-up dates for WH since the mid-1990s. ¹⁸¹ Most

of the change, an increase in the total ice-free period of about three weeks, came about 1998. Note that is three weeks total, not three weeks at breakup and another three weeks at freeze-up, as is sometimes claimed. The ice-free season has increased in SH by about 30 days but, as for WH, most of that change came in the late 1990s, with much yearly variation in breakup and freeze-up dates since then. 183

6 Prey base

Polar bears, seals, and sea ice

Ringed and bearded seals, and particularly their pups, are the primary prey of polar bears worldwide. In some regions, other seal species make up varying proportions of the diet: harp seals for Davis Strait and East Greenland bears, and ribbon seals for Chukchi Sea bears, for example. Walrus, beluga, and narwhal make up a small proportion of the diet in some areas. Polar bears also sometimes scavenge fat and meat remaining on beached whale carcasses (whether left due to natural death or aboriginal hunting), and it has even been proposed that polar bears survived the Eemian Interglacial, a period of warmth about 115,000–130,000 years ago, by switching to feeding on whale carcasses in summer rather than Arctic seals in spring. However, the authors, Kristin Laidre and colleagues, provided no evidence to support this idea.

Arctic seals have their pups in the spring on the sea ice. Most ringed and bearded seals, as well as several less-common species, are born from mid-March to mid-April or a bit later, depending on the location; harp seals are born earlier (February to mid-March) in less consolidated pack ice than the others. While it is true that some Arctic ringed seals give birth in stable shorefast ice close to shore, many others give birth well offshore in thick pack ice where polar bears also live and hunt in the spring. Although not often mentioned, there is documented evidence of pack ice breeding ringed seals in the Bering Sea, Sea of Okhotsk, Chukchi Sea, Davis Strait, and the Barents Sea. This finding is supported by genetic evidence. The presence of breeding ringed seals in the pack ice suggests strongly that polar bear spring hunting habitat includes all Arctic sea ice of suitable thickness over continental shelf waters, not just shorelines and fjords.

Seal pups are preyed upon by polar bears from the moment they are born. However, those that survive gain weight rapidly and are weaned after a short nursing period. They can more than double their birth weight by the time they are weaned, and can reach 50% fat by weight. They then remain on the ice for three or four weeks, before taking to the water to feed. During this period, the pups are a particularly important food source for fatcraving polar bears. Polar bears consume two-thirds of their yearly food supply in the spring (Figure 7). In some areas, polar bears can kill up to 44% of new born seal pups each spring if conditions are right. 192

From May to July, adult and subadult seals of all varieties haul out on sea ice while they moult their fur, but are harder for polar bears to catch than youngsters because they are predator-savvy. However, even though summer sea ice has routinely declined to less than 5m km² in recent years, there has still been plenty of ice remaining to act as a hunting platform for polar bears until the middle or the end of June or later, depending on the location.

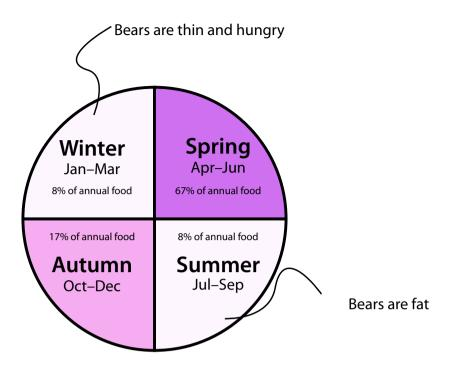


Figure 7: Polar bear feeding activity by season.

The most intensive feeding time is spring, followed by fall. Although some individuals have trouble eating enough in the spring due to inexperience, competition, old age, injury or disease, polar bears are usually hungriest in late winter, not summer as some people believe. ¹⁹³ Based on data from the polar bear literature, seasons as defined by Pilfold and colleagues in 2015. ¹⁹⁴

Seal numbers

Ringed and bearded seals

While ringed seals and bearded seals were both listed as 'threatened' under the US Endangered Species Act in 2012, there is no evidence that either species has declined in number or registered any other negative impact due to reduced summer sea ice. The 'threatened' status is based exclusively on the presumption that future harm will be caused by further reductions in summer sea ice. However, no other Arctic nation has taken this conservation step for ringed and bearded seals, and neither has the IUCN Red List, which lists both as 'Least Concern'.

Chukchi Sea polar bears have been doing better in recent years, with an extended openwater season, than they did during the 1980s. This is because the ringed and bearded seals that are their primary prey do most of their feeding in ice-free summer waters. ¹⁹⁹ More fat seals mean more fat seal pups the following spring for polar bears to eat. A recent study found that since 2007, with longer ice-free summers than occurred during the 1980s, the summer feeding period for seals was extended and they became extra fat. Well-fed female ringed seals produced fat healthy pups the next spring, which meant more food for polar bears when they needed it the most. It seems likely this is also the case in many other peripheral regions of the Arctic with wide continental shelves (such as the Laptev, Kara and Barents Seas) but not the Southern Beaufort. Oddly, in March 2013, less than six months after ringed and bearded seals were listed as 'threatened' with extinction in the USA, seal biologists were reporting to their peers that the results of their Chukchi Sea research contra-

dicted their dire predictions: less summer sea ice was actually better for ringed and bearded seals, not worse.²⁰⁰

Harp and hooded seals

Harp seals are an important alternate prey for polar bears in Davis Strait, Baffin Bay, East Greenland, and the Barents Sea. By 2015, there were an estimated 7.4 million harp seals in Atlantic Canada (range 6.5–8.3m), an exponential increase over the early 1980s when perhaps only half a million remained.²⁰¹ Relatively few harp seals give birth and breed in the Gulf of St. Lawrence (where there are no polar bears) but in some years they have suffered substantial mortality due to reduced spring ice conditions, which has happened more often in recent years.²⁰² However, the seals that whelp off Labrador and Newfoundland (where they are the main prey of polar bears) appear to have been less vulnerable to such changes, in the past and in recent years. From 1950–1990, poor ice conditions were present in the Gulf about one year in every ten but as in the past, most animals today likely move to the 'Front' ice off Newfoundland and Labrador to whelp when Gulf ice conditions are poor.²⁰³ Although a count of harp seal pups off Newfoundland and Labrador was scheduled for March 2017 (the first since 2012) in order to estimate the current size of the population, the results of that study have not yet been published.²⁰⁴

In East Greenland, the current size of the harp seal stock is about three times as high as it was in the 1970s (estimated at more than 600,000 animals, range 470,540–784,280)²⁰⁵. So, as for polar bears in southern Davis Strait, there are lots of harp seal pups for East Greenland polar bears to eat in the spring. However, for unknown reasons, hooded seals in the same area (called the 'West Ice') appear to be declining (although those that live off Newfoundland and Labrador are doing well). There are only about half as many hooded seals in East Greenland now as there were in 1997, and much fewer than there were in the 1950s.²⁰⁶ That's a huge *actual* decline, not a predicted one. The hooded seal in East Greenland was listed as 'vulnerable' to extinction by the IUCN in 2008 and again in 2015, but oddly, that fact hasn't been making headlines.

Walrus

As the USA stands out as the only nation that insists Arctic seals will be harmed by future declines in summer sea ice, as noted above, it was all the more surprising that in September 2017, the US Fish and Wildlife Service announced it would not pursue a plan to list Pacific walrus as 'threatened' with extinction under the Endangered Species Act. Walrus experts concluded there was no evidence of on-going harm or an imminent threat to walrus survival, which now concurs with the IUCN Red List assessment for this species. ²⁰⁷ Since then, the litigious environmental conservation organization *Center for Biological Diversity* has sued the USFWS for failing to protect the Pacific walrus but a court date has not yet been set. ²⁰⁸

7 Health and survival

Body condition

There has been no increase in the percentage of starving or dying bears in recent years compared to the 1980s, despite the hungry bear photos and videos that have gone viral on the

internet. While such images have been used to make points about human-caused global warming and loss of Arctic sea ice, none of the photos circulated to date show bears that were unequivocally harmed due to reduced sea ice and lack of prey. One photo distributed in 2015 showed a Svalbard-area bear with a badly injured leg; a 2017 *National Geographic* video of an emaciated Lancaster Sound (Somerset Island) bear, ²⁰⁹ which later went viral, almost certainly showed an animal suffering from cancer or another malady that caused profound muscle wasting preventing it from hunting and thus causing it to starve. Bears in Lancaster Sound normally spend the summer fasting on land and there is no reason to expect that bears on the west side of Baffin Island, in Lancaster Sound, were doing any worse than bears on the east side of the island, which have recently been doing well.²¹⁰

Indeed, by August 2018, strong pushback from viewers²¹¹ apparently prompted *National* Geographic to make a well-publicized apology, on their website and in their magazine, for the misrepresentation in the video, saying it had gone too far with the claim that 'this is what climate change looks like'. 212 In fact, there was no factual basis to support a link between climate change or sea ice and the bear's condition: local sea ice had not been unusually low in 2017, most bears in that region come ashore in August, and no other starving bears were seen. Not only was the video seen as a blatant piece of propaganda, it made viewers angry that nothing had been done to help the bear. Activist Cristina Mittermeier, a colleague of videographer Paul Nicklen who shot the film, admitted the footage of the emaciated bear was specifically taken to convey a message about climate change, but blamed National Geographic for the bad publicity.²¹³ Mittermeier also revealed details about the event that showed an even greater indifference to the suffering of the animal than anyone had imagined. Apparently, Nicklen spotted the bear days before his camera crew arrived and told no one. In addition, after shooting the video, Nicklen and Mittermeier watched the bear swim away without alerting local conservation officers of its plight or the danger it presented to local residents (starving bears are desperate and extremely dangerous). Overall, the incident educated millions of people that starvation is the leading natural cause of death for polar bears and put the public on notice that even an organization they thought they could trust is willing to throw ethical practices out the window when climate change is involved.

Female body condition of polar bears has been reported to be somewhat worse in a few areas (SB, SH, DS, BB), but not below threshold levels necessary for reproduction.²¹⁴ A recent mark-recapture survey for WH did not report female body condition, which means this metric has not been updated since 2007.²¹⁵ However, in SH, Martyn Obbard and colleagues determined that in the 2000s, females were on average about 31 kg lighter than they were in the 1980s and males 45 kg lighter. However, the number of bears in the population did not decline over the same period, which suggests that the small decline in body condition reported was not significant to survival. 216 Previous research on Western Hudson Bay bears captured between 1982 and 1990 stated that the critical weight for pregnant females was about 189 kg (below this weight, they lost the pregnancy). 217 Obbard and colleagues did not mention finding any SH mature females at or near this critical point in the 2000s, nor did any of the reports that documented a decline in body condition. Furthermore, a more recent SH survey (in 2016) that claimed to register a slight population decline (see details in SH section above) did not report data on body condition of SH females. 218 Considering that males can be over 500 kg and females over 300 kg by the time they come ashore in late summer, ²¹⁹ it is doubtful that an average weight loss of 31–45 kg would have an appreciable effect on bear survival or reproduction in any subpopulation.

In contrast, a recent paper reported that Southern Beaufort Sea females were having difficulty catching prey and noted a lack of seal pups in their diet in 2014–2016, which resulted in uncharacteristic spring weight loss. However, as noted above, this is likely to be due to the continuation of the thick spring ice events that have impacted the region every ten years or so since the 1960s.

Effect of record low winter ice

As far as is known, the recent very low sea ice extents (the lowest on record in March 2017 and the second lowest in 2018²²⁰) had no impact on polar bear health or survival. Evidence for this position comes from ongoing research from the region around Svalbard, Norway by Norwegian Polar Institute biologists, who found no differences in body condition of adult male polar bears they caught in the springs of 2017 and 2018 (March–May) compared to those caught in previous years.²²¹

Hybridization

Claims of recent widespread hybridization of polar bears with grizzlies, known for years from the Central Canadian Arctic,²²² were disproven in 2016 and 2017.²²³ No further hybrids have been reported since 2014. This should have put to rest the hybridization-caused-by-global-warming myths, but it has not. For example, the January 2018 issue of *National Geographic* and the 10 February 2018 issue of *New Scientist* both repeated claims about grizzly/polar bear hybrids that disregarded new evidence.²²⁴ At least one other online article along similar lines followed later in the year.²²⁵

Effect of contaminants

Contaminants have been shown to be present in polar bears, but have not been shown to have done any harm. Most of the data are from Eastern Greenland, where there has never been a polar bear population count. Even if harm could be shown to have occurred, no impact on population size could be inferred. One researcher undertook a long and extensive review of all the toxicology research done on polar bears to that date²²⁶ and noted that:

published polar bear data included in this review are correlative and descriptive and therefore do not directly demonstrate contaminant mediated cause and effect relationships.

While it is true that some biological effects have been recorded for a number of substances (e.g. sizes of male (but not female) skulls, changes in gene function, reduced penis bone density), it has not been demonstrated that any of the changes documented have negatively affected polar bear health or population size. For example, there is no evidence that any penis bones of polar bears in East Greenland have broken in recent years due to low bone density. There is only a suggestion that this could, theoretically, happen at some time in the future if the trend in density continues. In short, all of the so-called 'evidence' for negative effects of organic pollutants on East Greenland polar bears is currently circumstantial and inconclusive. Similarly, a report in 2018 that found 'hundreds' of previously unknown toxins in polar bear blood received much media attention but nevertheless provided no evidence that these chemicals had or would present health risks to bears (or to those who consume polar bear meat). 229

Swimming bears

There have been no further reports of polar bear deaths due to drowning during the open water season since 2004, and no evidence has been presented to show that long-distance swims are detrimental to the health or survival of polar bears. One group of researchers found that bears in Hudson Bay made few long-distance swims (>50 km) in 2007–2012, and 60% of those started on pack ice and ended on land during sea ice breakup in July; more Beaufort Sea bears undertook swims than Hudson Bay bears but 80% of BS swims took place before the September sea ice minimum, and bears started and ended their swims in the pack ice as they moved north with the retreating ice edge. The media were impressed with the weight lost during a single long-distance swim made by a BS female and cub in 2008. This feat was reported in 2011 and promoted again in 2017. However, a comparison of the numbers show the female lost slightly less weight during her 63-day swim and subsequent walk over the ice (49 kg or 109 lbs) than a typical bear sitting on the shore of Western Hudson Bay in the summer (54 kg or 119 lbs or 0.85 kg per day).

Furthermore, a study published in 2018 found that some Svalbard females made notable long-distance swims and had astonishing diving capabilities.²³⁵ These new data called into question the prediction made by lan Stirling just a few years ago that because of their apparently limited diving abilities, polar bears would be unable to evolve rapidly enough to deal with the abrupt sea ice changes predicted for the future.²³⁶

Denning on land

There has been no statistically significant change in proportion of Southern Beaufort females that make their dens on the sea ice (51%) versus on land or near-shore ice (49%) between the mid-1980s and 2013, despite marked increases in the length of the ice-free season. ²³⁷ Karyn Rode and colleagues ²³⁸ examined factors that might have been responsible for the higher reproductive success of both Southern Beaufort and Chukchi Sea females that made their dens on land rather than sea ice but considered only spring and fall snow fall amounts, autumn ice conditions, and spring and fall air temperatures: in other words, they looked at everything except sea ice thickness in spring and availability of newborn prey in spring, conditions which are known to have had a very strong negative effect on survival of bears in the Southern Beaufort from 2004–2006, almost certainly impacting near-shore or land-denning bears more than ice-denning bears. ²³⁹

Ice-free period on land

In recent years, the SB has been virtually 100% covered by sea ice between June and November, and the majority of bears stay on the ice as it retreats north in the summer; only a small fraction (17.5%) stay on land.²⁴⁰ Bears that spend all or a part of the summer on land seem to benefit from scavenging on the carcasses of bowhead whales that have been legally harvested by aboriginal residents,²⁴¹ although it is primarily males and mothers with cubs (not pregnant females) that use these resources.

Threats from oil exploration and extraction in Alaska

In 2018, renewed concerns were expressed regarding the risks to polar bears from planned oil exploration and extraction activities in the Arctic National Wildlife Refuge (ANWR) area of Alaska.²⁴² However, less than half of the female portion of the Southern Beaufort Sea population makes maternity dens along this area of the coast, ²⁴³ where they would be most at risk of disturbance. And biologists have found that while females are generally loyal to either land or sea for denning, as well as to a particular stretch of coast, they were not loyal to a specific place. Such flexibility is probably necessary because annual variations in weather, sea ice conditions and prey availability impact bears' choice of where to den.²⁴⁴ In other words, there is strong evidence to suggest that if drilling or other activities were to disturb a pregnant female at a particular den location one year, she simply would not try to den in that spot again. Moreover, it is unlikely she would den in the same spot even if she was *not* disturbed. In addition, the small proportion of the polar bear population that spends some part of the summer on land are concentrated at the whale bone piles at Kaktovik and a few lesser known beach sites, which should be easy for drilling and exploration crews to avoid.

It is worth mentioning that oil exploration activities in the 1990s in the Eastern Beaufort (around Tuktoyaktuk in Canada) and in the Canadian High Arctic in the 1970s were expected to cause a marked increase in the number of defense kills and unacceptable disruptions to denning.²⁴⁶ But impacts on polar bears have been so minimal that we've heard virtually nothing about them.²⁴⁷ Similarly, there has been the potential for oil-related activities to cause disruption to denning outside the ANWR, a little further west along the Alaskan coast at Prudhoe Bay in the National Petroleum Reserve (the largest oil field in the USA). But since exploration began at this site in the 1960s, ²⁴⁸ there have been virtually no problems with polar bears (either from disruption of feeding and denning activities or due to excessive defense of life or property kills).²⁴⁹ More specifically, biologist Steven Amstrup looked at 20 polar bear dens located within the ANWR between 1981 and 1992 and found that, contrary to expectations, virtually all females were exceptionally tolerant of the kind of human activities associated with oil exploration and drilling (including aircraft, snow machines, seismic surveys, and oil field operations).²⁵⁰ Overall, the oil industry in Alaska and western Canada has a very good track record of dealing responsibly with polar bears through a combination of education and precautionary practices.²⁵¹ In conclusion, recent worries about potential threats to polar bears from oil exploration and extraction in the ANWR seem to have been overblown.

Litter sizes

Within the three Hudson Bay subpopulations, litter sizes estimated from recent autumn surveys of cubs-of-the-year varied only slightly up to 2016 (Table 2). No trends in autumn litter sizes over time were found for BB bears between 1997 and 2013, and the mean 2011–2013 litter size (1.55) was similar to FB and SH in 2011, where populations were considered stable. For Kane Basin, mean autumn litter size in 2012–2014 was similar to WH in 1984–1986 and 2016. SH litter size had declined slightly between 2011 and 2016 by a lesser amount (1.56 to 1.46) than WH litter size had increased over the same period (1.43 to 1.63). Does this indicate WH could be increasing in size and SH decreasing? That is presently unclear, in part because there were about twice as many SH females with litters in both 2011 and 2016 as

there were in WH. No explanation for these differences in litter sizes have been suggested, but one point is abundantly clear: recent litter sizes have been nowhere as low as they were in WH in 1985–1992 (Table 2), except for WH in 2011.

Not included in Table 2 are data for Chukchi Sea litters reported by Eric Regehr and colleagues. This is because they were collected in the spring rather than autumn (2.18 for cubs-of-the-year and 1.61 for yearlings). As noted in the CS status section, however, the rate of triplet litters in 2016 was almost 8%, a frequency seen previously only in WH during the 1970s and 1980s (and rarely elsewhere). Although polar bear specialist Nick Lunn claimed in 2018 that no triplet litters had been born since 1996 in WH, in fact two photos of triplet litters have been posted on the internet in recent years: one in 2011 and another in 2018. There are likely others that have not been seen or photographed. Nevertheless, there have been no published data reporting the incidence of triplet litters in WH since 1992, which means Lunn's claim is scientifically untenable.

8 Evidence of flexibility

Den locations

In the Barents Sea, where in some recent years the sea ice has not returned to the east coast of Svalbard in time for pregnant females to access traditional denning areas in fall, it appears that the bears affected have been sufficiently flexible to use the much colder, but still productive, islands of the Franz Josef Land archipelago instead.²⁵⁸

In Baffin Bay, females in 2009–2015 entered land dens a bit later in the autumn than they did in 1991–1997 (about 5 October vs 5 September) and made the dens at higher locations but emerged at similar times in both periods. However, no negative effects of these changes were noted.²⁵⁹ According to one study conducted in 2013, while females that made maternity dens on land in the Southern Beaufort (about 51%) and the Chukchi Sea (about 84%) had a higher survival rate of cubs than those that made dens on the sea ice, it was not clear precisely why this was so.²⁶⁰ Overall, however, flexibility in choosing where and when to enter a den is evidence that polar bear females have the biological plasticity necessary to survive changing environmental conditions.

Feeding locations

In 2013, fewer Baffin Bay females were traced moving south into Davis Strait in winter/spring to pursue harp and hooded seals than in 1997. Similarly, in summer, fewer bears visited Lancaster Sound, where there is often remnant sea ice to use as a hunting platform, than did so in the 1990s. More BB females in 2013 remained in the northern portion of their range during the ice-covered seasons than they did previously. ²⁶¹ These changes in distribution of female bears appear to relate to feeding behaviour. While the authors of the study attempted to correlate changes in bear movements with changes in sea ice coverage between the early 1990s and the 2009–2015 period, there appeared to be no attempt to consider potential changes in prey availability that may have taken place over that time. ²⁶²

An older example of this kind of flexibility was the documented movement of bears and seals into the Chukchi Sea during the catastrophic 1974 and 1975 episodes of thick spring ice in the Eastern Beaufort. ²⁶³ In the 1960s, Christian Vibe also described seals and bears moving in response to decadal cycles of change in sea ice cover along the Greenland coast. ²⁶⁴

More recently, the small proportion of the subpopulation of polar bears that spend the summer on shore rather than on sea ice in the Southern Beaufort Sea have been shown to benefit from feeding on whale carcasses left from Inuit subsistence hunting. However, aside from whale carcasses, there is little evidence that terrestrial foods make a difference to the body condition or survival of bears that spend all or part of the summer onshore in the ice-free season. While polar bears have been documented eating a variety of foods while onshore, from ground-nesting birds and bird eggs to caribou, grasses, berries, and seaweed, there is little evidence this makes any difference to body condition or survival over the short or long term.

Although the reasons for long-distance moves are often not clear, they do happen. A four-year-old female who had not yet given birth traveled from the Canadian area of the Southern Beaufort Sea to Wrangel Island in the Chukchi Sea after being captured and tagged in late April 2009.²⁶⁸ Previously, another bear, an adult female with two cubs of the year who was tagged in late May 1992, moved from off Prudhoe Bay in the Southern Beaufort Sea, crossed the Arctic Basin to with 2 degrees of the North Pole, and ended up in northern Greenland.²⁶⁹

Genetics

One recent, widely publicized genetics paper suggested there is evidence that polar bears have already started moving from the periphery of the Arctic towards a sea ice 'refugium' in the Canadian Archipelago region in response to recent declines in summer sea ice. However, a follow-up analysis that did not get any media attention found 'methodological shortcomings' (including small and unbalanced sample sizes) and 'errors of interpretation' undermined the conclusions of the first study.²⁷⁰ The second study did not find evidence of recent widespread movement towards the Canadian Archipelago, but did confirm the existence of a genetically unique cluster of bears in Norwegian Bay previously identified by other researchers.²⁷¹ Norwegian Bay is located at the north end of the Canadian Archipelago and, while it is dominated by multiyear ice, it has two large polynyas that have a few ringed seals and also support walrus and bearded seal populations.²⁷² Anecdotal accounts from local Inuit suggest that Norwegian Bay bears are 'different' from those in the surrounding area, ²⁷³ thus corroborating the two independent genetic studies. It is possible this subpopulation contains descendants of a previous population since gone into decline.²⁷⁴

One of the most recent genetic studies²⁷⁵ emphasized that the polar bear, as a species, survived more than one previous warm period when there was virtually no summer sea ice.²⁷⁶ Sea ice has varied both over the short term (i.e. decades-long climate oscillations) and the long term (glacial-to-interglacial cycles of thousands of years). Over the last 1.5 million years, for example, there have been periods of much less ice than today (including ice-free summers), but also periods with much more ice but no biological extinctions.²⁷⁷

Polar bear population numbers may have fluctuated somewhat in conjunction with these sea ice changes, but the polar bear as a species survived, and so did all of the Arctic seal species they depended on for food, including Pacific walrus.²⁷⁸ The survival of polar bears through these large changes in sea ice cover indicates that these Arctic marine mammals, in an evolutionary sense, have the necessary built-in flexibility (called 'plasticity' in biology jargon) to survive in their highly-variable habitat.²⁷⁹ Although some have suggested that the low genetic diversity of polar bears makes them especially vulnerable to extinction,²⁸⁰ there is little support for this notion in the scientific literature.²⁸¹

9 Human/Bear interactions

Attacks on humans

A major 2017 scientific summary of polar bear attacks on humans (1880–2014), authored by biologist James Wilder and colleagues, ²⁸² concluded that such attacks are extremely rare and that the threat to human safety from polar bears is exaggerated. However, this may be because they essentially ignored attacks on Inuit and other indigenous people that live and hunt in the Arctic. By attempting to generate information that could be assessed with statistical methods, the authors ended up with data so skewed and incomplete that it does not provide a plausible assessment of the risk to humans of attacks by polar bears. Acknowledging that well-reported attacks on Europeans (or recorded by them) make up the bulk of the data used in the paper does not adequately address the weakness of the authors' conclusion that polar bears are not particularly dangerous.

This means that, except for well-reported incidents in the last few decades, virtually all attacks on the people most likely to encounter polar bears were not included in this study and the authors discount the almost perpetual danger from polar bear attack that Inuit and other indigenous people endured – and still endure in many areas – because those people in the past existed in 'relatively low numbers.' As discussed below, two Inuit hunters in Canada who were mauled to death by polar bears in 2018 are prime examples of these shortcomings.

The Wilder paper focused much attention on the potential for increases in polar bear attacks on humans due to sea ice loss blamed on human-caused global warming.²⁸⁴ However, it did not consider the increased risk stemming from the relatively larger proportion of adult males in polar bear populations nowadays, a fact of life in growing populations, but also a function of hunting restrictions. Adult males dominate younger ones, and frequently steal their kills,²⁸⁵ which can cause the young bears to become nutritionally stressed and at risk of attacking humans. In fact, lan Stirling warned in the early 1970s that a complete hunting ban, such as Norway had just imposed in Svalbard, might increase polar bear–human conflicts.²⁸⁶

Problem bears and attacks in winter/spring

Winter (January–March) is the leanest time of year for polar bears (Figure 7), since fat Arctic seal pups won't be available for another 2–3 months and meals for polar bears are hard to come by; this makes the bears especially dangerous when they come into contact with humans.²⁸⁷ By early spring, bears are in hunting mode, as they pack on as much fat as possible to aid their survival over the summer months of fasting, and humans do well to avoid being the focus of these hunts.²⁸⁸

Although over the last few decades, winter and early spring incidents have been relatively rare, there are now many more polar bears than there were in the 1970s, as well as more people living in many coastal Arctic communities. This means that problems with bears in the coldest months are likely to increase. More bears out on the ice in winter especially will almost certainly create more competition for the few seals that are available. As a result, some bears might look for alternative sources of food. On land in winter, bears are attracted by caches of frozen meat, cemeteries, odours of cooking food, food fed to dogs and the dogs themselves, stored food, garbage and sewage, as well as man-made petroleum prod-

ucts and other industrial material (such as oils and lubricants, vinyl seats and plastic-coated cables), antifreeze and insulation.²⁸⁹

The incidents mentioned in the following subsections are anecdotal, and are not part of a comprehensive survey that would make them scientifically significant. However, until such a survey is undertaken, they are noted here for perspective on the reports of summer incidents and attacks on humans that often garner more media attention.²⁹⁰

Svalbard 2017 and 2018

In late January 2017, a polar bear female with two cubs (possibly two-year-olds) were reported near the community of Longyearbyen on the west coast of Svalbard, where there was no sea ice. The bears probably traveled overland from the east coast where spare sea ice existed. The bears were not reported to have been thin, starving, or in poor condition, and had thus far not caused any problems aside from frightening people. Helicopters and snowmobiles were used to chase them away from the community but, even so, the bears remained in the vicinity for several weeks.²⁹¹

In 2018, by early January, ice extended as far south as Hopen Island, a remote location used by females for denning in favourable ice years. ²⁹² In March, a meteorologist stationed on Hopen reported seeing a total of fourteen bears within 24 hours during an overnight cross-country ski trip to a small cabin 7 km from where he worked, including females with cubs. Two bears looked into the window of the cabin while he was inside and another followed him as he skied back to his work station, coming so close to him and his two dogs that he had to fire a warning shot to make it move off. ²⁹³

In late spring (3 June), a bear in good condition broke into the storage cabin of a remote luxury hotel about 90 km west of Longyearbyen (on the tip of the fjord) by pushing open a newly-installed garage door that somehow closed behind it. The bear ripped into garbage stored there and consumed bags and boxes of food and chocolate. He finally left through one of the many windows he had broken. According to the hotel manager, the garage door used to gain entry to the storage area needed replacing because a visit by another bear in February had destroyed the old one.²⁹⁴

Eastern Hudson Bay/Hudson Strait 2017 and 2018

A 'very fat' polar bear was reported outside the community of Inukjuak, Eastern Hudson Bay, on Saturday 25 February 2017.²⁹⁵ This was a rare occurrence: according to the mayor, the community had not seen a bear onshore in nearly 30 years. The bear was a young, subadult female in excellent condition but it was shot for safety reasons. Its condition was surprising, as subadults are likely to be in poorer condition than adults at any time of year, due to their lack of hunting experience and competition with adult males.²⁹⁶ Polar bears in Hudson Bay travel with the retreating ice to the western and southern shores so, with some exceptions, they usually only have access to the east coast during winter through spring.

Further up the east coast of Hudson Bay a few weeks later, in early March 2017, there was a late-night encounter with a thin and hungry polar bear in the northern Quebec community of Ivujivik on the edge of Hudson Bay. It was the fourth defence kill of 2017 (and the second that month) for this community, coming after a large number of bear sightings by residents that winter.²⁹⁷ This bear was thin and obviously dangerous but was shot before anyone was hurt.

In 2018, on the 4 March, a young polar bear, perhaps only two years old, came ashore and wandered about the village of Puvirnituq, on the northwest coast of Hudson Bay in northern Quebec.²⁹⁸ It was shot for safety reasons by a local hunter. This was the first time a bear had ever come into the community in living memory and residents suggested a big storm the night before may have caused the animal to become lost.

Labrador and Newfoundland 2017 and 2018

After only about a half dozen sightings in 2016, in 2017 there were well over a dozen reports of polar bears onshore in Newfoundland and Labrador.²⁹⁹ In 2017, unusually cold conditions and heavy sea ice offshore persisted late into the season.³⁰⁰ Considering Newfoundland alone, one or two bears have been reported every spring since about 2012,³⁰¹ but there were more than half a dozen sightings (involving at least nine bears) from March onward in 2017.³⁰² As a result, 2017 may have had the largest number of bears ashore in Newfoundland since about 1880.³⁰³

However, sightings and problems with bears in good condition were even higher in the spring of 2018, although there were fewer Labrador incidents (especially in January and February). March was particularly busy:

- on the 6th, a bear strolled through the streets of St. Lunaire-Griquet on the Northern Peninsula of Newfoundland;³⁰⁴
- on the 7th, police in Elliston (outside Bonavista in northeastern Newfoundland) found footprint evidence of an onshore visit;³⁰⁵
- on the 8th, four bears (likely a mother with a triplet litter of almost-grown cubs) were spotted on shore outside of Red Bay on the Labrador coast;³⁰⁶
- from the 10–14th, perhaps as many as seven (but at least four) bears were spotted in or around communities on the Northern Peninsula; ³⁰⁷
- on the 14th a bear was spotted on Fogo Island off Newfoundland. 308

On the 2nd of April, another bear in good condition was spotted onshore outside of Bonavista, Newfoundland.³⁰⁹ After that incident, there were several others later in the season: assisted by an iceberg, a bear in good condition came ashore near St. Lunaire-Griquet on the 6th of June,³¹⁰ at least three bears including a mother and cub (and perhaps four altogether) were spotted around St. Anthony between 21–24 June,³¹¹ and a bear was removed from the community of Makkovik on the coast of Labrador for safety reasons on July 5th.³¹²

Therefore, a minimum of twelve polar bears were spotted onshore in Newfoundland in 2018 – and perhaps as many as sixteen– not counting those seen in Labrador (which may not always make the news). This figure surpassed the nine bears recorded in 2017. Sea ice was somewhat less extensive in 2018 than in 2017, although much of the ice was thicker in 2017. There was also ice off the northern peninsula of Newfoundland until late May in 2018, compared to about the middle of June in 2017. However, variable ice conditions are unlikely the reason for the marked increase in polar bear sightings over the last two years compared to previous years. It is known that the Davis Strait subpopulation was heavily impacted by commercial whalers in the late 1800s and early 1900s³¹³ and is still recovering.³¹⁴ Abundant prey in the form of harp and hooded seals,³¹⁵ as well as competition among a thriving population of bears for those seals, may only now be encouraging individuals to wander to the southern limits of the region.

Problem bears and attacks in summer and autumn

In areas where all of the subpopulation comes ashore during the ice-free season, the usual dynamic between polar bears and humans is changed. For five months or so in some regions, but less in others, encounters between bears and people become much more likely. While fatal attacks have always been relatively rare, the number of bears shot or removed before tragedy strikes (especially in remote regions) have only recently been closely tracked. ³¹⁶ For example, since polar bears have been protected in Canada, defence kills in Nunavut have been counted as part of the yearly quota of bears that a community is allowed to hunt, so they were rarely reported as something other than a legal harvest. The same may be true in Greenland, where bears are also hunted by native residents. In contrast, in the 1960s and early 1970s, many 'problem' bears in the community of Churchill, Manitoba were shot every year in defence of life or property, but presumably all were officially reported. ³¹⁷

Three events put polar bear attacks at centre stage in 2018.³¹⁸ Two fatal attacks occurred in the Canadian Arctic, with a third near-fatal mauling in Svalbard. The two Canadians killed were Inuit residents and the third attack victim (who lived) was from a tourist ship. However, the responses to these events were remarkably different.

The first fatal attack by a polar bear of 2018 occurred in early July outside the community of Arviat, an Inuit hamlet of more than 2,600 residents that sits 250 km (about 155 miles) north of Churchill on the northwest shore of Hudson Bay. On the evening of 3 July 2018 (about 7:30 pm), 31 year old Aaron Gibbons was mauled to death by a polar bear on Sentry Island, a barrier isle about 10 km offshore from Arviat ('Eskimo Point' on old maps). The attack occurred when a polar bear started to stalk one of Gibbons's three young children, who were on the island with their father to collect Arctic tern eggs. Gibbons put himself between the kids and the bear so they could run to the safety of their boat. Gibbons was subsequently mauled to death while his children watched and his terrified daughter called for help on the boat's radio. Unfortunately, he did not have his gun at hand at the time and died soon afterward from his injuries. Another person on the island heard the screams from Gibbons and his children and ran over to shoot the bear. It was an adult male and conservation officers who later examined the body described it as in 'fair' condition.³¹⁹

In contrast, the last fatal attack in WH also happened in early July 1999, near Rankin Inlet. Two people were seriously injured and another mauled to death by a young bear, about one and a half years of age, that had probably just left the care of its mother. Bears weaned in their second spring were less common in WH by 1998 compared to previous decades but still made up between 15–20% of all yearlings captured. Young bears 2–4 years old are notoriously unpredictable and dangerous.

And while the bear that killed Aaron Gibbons must have left the sea ice much earlier than usual, perhaps as early as the third week of May, he was not forced ashore by receding ice. There was still abundant ice remaining on Hudson Bay in late May. But for some reason, the bear chose to leave the ice near Arviat in the northwest portion of Hudson Bay rather than continue hunting seals until late June or early July as most other WH bears did that summer (when they left the ice near Churchill or points south).³²³ According to local informants, perhaps as many as a dozen other bears were in the general area of Arviat at the time of the attack, suggesting some attractant – perhaps the tern eggs sought by the Gibbons family, perhaps eggs and fledglings of other waterfowl that nest in the area – gave these bears a reason to come ashore much earlier and much further north than the rest of the population.³²⁴ Shortly after the fatal attack, another bear was shot because it repeatedly

approached a group staying in cabins outside Arviat and refused to be deterred by warning shots.³²⁵ These two justified defence kills apparently used up all of the tags from Arviat's quota: any other kills made afterward would be considered illegal.

The second fatal attack occurred a bit further north, at the southwest edge of the Foxe Basin polar bear subpopulation region, on the morning of August 23. A party of three Inuit hunters from the community of Naujaat had boat trouble on the first day of a planned threeday hunting trip on 21 August. They took refuge on nearby White Island, but hours later, wind blew extensive ice onshore and they were prevented from leaving. On the morning of the attack, as they awaited rescue (knowing they would soon be reported overdue), the three were having their morning tea when an adult female polar bear accompanied by a yearling cub came at them. Leo Ijjangiag fired a warning shot but the bear grabbed Laurent Uttak by the head. But when Darryl Kaunak tried to run away, the bear turned on him instead. She mauled Kaunak until he was nearly dead. Ijjangiag's rifle had jammed after the warning shot but as soon as he found another rifle, he shot the bear dead, then the cub. His friends administered first aid, but Kaunak died a few hours later. Attracted by the carnage of three bodies on the ground, more bears came around and threatened the survivors; Ijjangiag killed two of them. The Canadian Coast Guard icebreaker sent to rescue the men could not get through the thick ice to their location but they were eventually spotted by the ship's helicopter and taken to safety – three long days after the attack. 326

Conservation officers later said three of the four bears found at the site after the rescue were in good condition (the carcass of the fourth could not be located). There had been an abundance of sea ice in the region at the time: the bears were not 'forced' off the ice, nor were any of them starving. The men were not near a community full of attractants, nor were they surrounded by meat or refuse from hunting activities (since they had not yet been hunting). The fact that this was an attack by an adult female made this incident especially disturbing, since most polar bear attacks are initiated by young males in poor condition. This female appeared to be fearless, and the presence of a cub almost old enough to fend for itself was not likely a factor, since polar bears are not especially protective of cubs older than newborns just out of the den. 328

Local Inuit blamed both attacks on an increased abundance of bears and perhaps bears habituated to the tourists that flock to the Churchill area to see bears up close. However, at least three polar bear specialists said the attacks were caused by lack of sea ice. ³²⁹ But trends of generalized sea ice decline do not explain local conditions at the times the attacks took place: state of the sea ice was not a plausible factor in either incident. However, because of the wide margins of error involved in estimating population sizes, it is entirely possible that the Inuit are right: that actual numbers of WH bears on the ground have increased since 2012 or so (about the time Arviat noticed more bears), even if the reported 'mean' of official counts had declined slightly (see Section 3). At the same time, or alternatively, a redistribution of WH bears may have occurred, with more bears now spending most of their time to the north of Churchill (and thus active close to Arviat and Rankin Inlet) than they did in 2004. ³³⁰

The attack in Svalbard was quite different from the other two. It occurred on 28 July when a contingent of four polar bear guards from the German cruise ship *MS Bremen* went ashore on a remote island in the Sjuøyene group to check for the presence of bears before tourists from the ship would be allowed ashore; the shore leave was not for observing polar bears, as bears were only viewed from aboard the ship.³³¹ Although the guard was armed, he was ambushed and disabled by the bear before he could protect himself. Warning shots from his colleagues did not deter the bear, who was subsequently shot by one of the other guards

but not before the first guard suffered serious head injuries.³³² Pictures provided of the bear showed he was an emaciated adult male, age undetermined, in much the same condition as the Canadian bear promoted in the *National Geographic* video that caused so much trouble a year earlier – which shows just how dangerous a starving bear can be.

By January 2019, as far as is known, no report had been released regarding the necropsy on the bear. However, it seems likely that if he hadn't been shot, he would have died a natural death from starvation within weeks of the attack. Most bears are in their best condition at that time of year and the fact that he was so very thin suggested he had not been in good condition when he came ashore or had been ashore for many months. Lack of sea ice cannot be blamed for his pitiful condition (although some have tried), 333 because bears in this region can chose to remain on the ice throughout the summer and autumn months, where they can continue to try and hunt seals. The bear made a poor decision to leave the ice because he became stranded when the ice retreated.

The enormous hue-and-cry generated by environmentalists and anti-hunting factions on social and news media over the death of the Svalbard bear dwarfed the responses to the deaths of two lnuk hunters.³³⁴ Most people who got angry about the Svalbard mauling were simply misinformed: based on early but incomplete reports of the incident, they thought, incorrectly, that ecotourists had come to the island to view polar bears and shot a bear that came too close. However, the accusation from some lnuit in Nunavut that people care more about polar bears than they do about people whose lives are threatened almost daily by their presence³³⁵ seemed substantiated by the disproportionate outrage prompted by the death of the Svalbard bear. Inuit residents of Nunavut were angry that their lives were at risk all year round, here and now, while scientists continued to focus on protecting bears from becoming extinct sometime in the future.³³⁶ This point of contention came on top of others that had been brewing between the two groups for years, and in late 2018, the government of Nunavut released a draft management plan for polar bears that gave voice to their indignation (see Discussion below).³³⁷

10 Discussion

In Canada, where perhaps two-thirds of the world's polar bears live, the Committee on the Status of Endangered Wildlife (COSEWIC) decided in 2018 to continue to list the polar bear as a species of 'Special Concern' rather than upgrade the status to 'Threatened.' Despite 2018 summer sea ice levels remaining around 3–5m km², as they have since 2007, polar bear numbers continued to increase, albeit slowly. Taking studies published in 2018 into account, the current mid-point estimate is about 29,500, with a wide margin of error.

It seems hard to believe that the sea ice models used in 2005 to predict ice coverage over the 21st century could have been so flawed and that the polar bear survival models that predicted a 67% decline in abundance could have been so far off the mark. However, sea ice and polar bear data published by 2018 confirm that this is so.³³⁸ The most recent IUCN sea ice models (from 2015) used by polar bear specialists predicted nearly ice-free conditions in summer before mid-century, even without taking possible effects of CO₂ into account.³³⁹ The polar bear survival models based on these forecasts suggested that by mid-century, a 30% decline or more in polar bear numbers could happen – or at least that there would be a 70% chance of such a decline.³⁴⁰ In other words, experts now say we should expect an ice-free summer much earlier than previously predicted, regardless of CO₂ emissions, but

anticipate that 10,000 or so fewer polar bears will die because of it. That's a huge reversal since 2005 and a tacit admission that previous predictions were indeed unsound.

In 2018, the results of the first-ever population count of the Chukchi Sea were published. Western Hudson Bay inexplicably had an earlier-than-the-1980s freeze-up for the second year in a row, *National Geographic* apologized for promoting misinformation via its 'starving polar bear video,' and potential impacts of drilling for oil in Alaska got overblown.

Moreover, 2018 was the year that Inuit in the huge Canadian territory of Nunavut became truly fed up with scientists insisting that polar bear numbers were declining when their own experiences told them otherwise. Canadian Inuit have taken the necessary steps towards changing their wildlife management focus for polar bear from encouraging population growth and protecting bears to ensuring human safety and protecting human life. ³⁴¹ This decision arose out of a long-standing conflict between Inuit and polar bear specialists, ³⁴² but took on a new urgency in 2018 after so little change in the attitude of scientists, ³⁴³ and two residents killed by bears in as many months. The public outcry when a polar bear was killed for attacking a German polar bear guard from a tourist ship overwhelmed the reaction to the news, a few days later, that yet another Inuk hunter had been killed by a bear in Canada. The incident reinforced the impression held by Canadian Inuit that many people, including polar bear researchers, valued the life of a polar bear over a human life – especially an Inuit life. An editorial in a Nunavut newspaper that named polar bears the 'newsmaker of the year' for 2018 had some harsh words to say about the contentious situation: ³⁴⁴

But in Nunavut, the damage that environmentalists have inflicted on their cause will likely last for generations. Growing numbers of people in Nunavut not only believe polar bears are a threat to public safety. Growing numbers also believe that scientists and government wildlife managers are their enemy.

On that last point, the condescending attitudes of some researchers and government officials has been rather less than helpful.

For example, the federal Department of Environment and Climate Change said last fall, in a submission to the wildlife management board, that the Inuit position is 'inconsistent with the federal listing of the polar bear as a species of special concern in Canada.'

That tone-deaf response simply reinforces the Inuit belief that governments value the lives of polar bears more than they value the lives of human beings.

The Nunavut Polar Bear Co-Management Plan presented in November 2018 to the Nunavut Government began with this basic premise:

Over the last 50 years polar bear management has focused on recovery of polar bear numbers, which has largely been achieved. The focus of polar bear management now shifts to maintaining, or reducing numbers in areas where public safety is a concern and/or where there are detrimental effects on the ecosystem due to increased numbers of polar bears.

Inuit have the political power in Canada to legislate such game-changing polar bear management decisions whether or not scientists and federal (or international) government officials agree. This has huge implications for the species because perhaps as many as two-thirds of the world's polar bears live in Canada and most of them reside in Nunavut³⁴⁵ – including the so-called 'Last Ice' region of Norwegian Bay that some think might be an important global warming refuge for polar bears if summer sea ice ever does decline to zero.³⁴⁶ Ultimately, as Nunavut polar bear management plans prioritize keeping citizens safe, polar bear specialists in Canada and elsewhere may be forced to report honestly and openly on

the existing status and health of the animals they study, without the voice-of-doom overlay and anxiety for the future that has colored their reporting of research results over the last three decades.

Notes

- 1. Obbard et al. 2010.
- 2. The author has published original research results in related fields (Crockford 1997a,b, 2016; Crockford *et al.* 1997, 2011; Koop *et al.* 2000; Olesiuk *et al.* 1990; Tollit *et al.* 2009; Wilson *et al.* 2011), research on evolutionary theory that includes polar bears (Crockford 2003a–b, 2004, 2006), research on evolutionary theory that includes geological and atmospheric processes (Crockford 2009), reviews, critiques, and synthesis reports on polar bears and walrus (Crockford 2008a, 2012a,b, 2014a,b, 2017a–e), reviews and synthesis reports on Arctic climate and seals (Crockford 2008b, 2015, Crockford and Frederick 2007, 2011), critiques/commentaries in related fields (Crockford 2002, Crockford and Kuzmin 2012; Rolland and Crockford 2005), and edited a volume of original research in a related field (Crockford 2000).
- 3. https://www.amazon.com/s/ref=dp_byline_sr_book_1?ie=UTF8&text=Susan+J+Crockford&search-alias=books&field-author=Susan+J+Crockford&sort=relevancerank and https://susancrockford.com
- 4. Crockford, S. 2017. Testing the hypothesis that routine sea ice coverage of 3–5 million km² results in a greater than 30% decline in population size of polar bears (*Ursus maritimus*). *PeerJ Preprints*, 2 March 2017. Doi: 10.7287/peerj.preprints.2737v3.
- 5. Crockford 2014a-c, Crockford 2015a,b, Crockford 2017b-d.
- 6. Amstrup et al. 2007; US Fish & Wildlife Service 2008.
- 7. Wiig et al. 2015; Regehr et al. 2016.
- 8. Aars et al. 2017; Crockford 2017a; Crockford and Geist 2018; Dyck et al. 2017; SWG 2016b.
- 9. AC SWG 2018; Obbard et al. 2018; Regehr et al. 2018.
- 10. Larsen 1972.
- 11. Crockford 2017a; Crockford and Geist 2018.
- 12. Amstrup et al. 2007; USGS 2017.
- 13. ACIA 2005.
- 14. Crockford 2017a
- 15. Hunter et al. 2007, 2010.
- 16. Crockford 2017a; Crockford and Geist 2018.
- 17. Regehr et al. 2018; AC SWG 2018; See also https://arctic.ru/environmental/20180220/719437.ht ml.
- 18. Aars 2018.
- 19. Wiig et al. 2015; Regehr et al. 2016.
- 20. USFWS 2008; USFWS 2016.
- 21. Akçakaya et al. 2006; Crockford 2017a; Aars et al. 2006.
- 22. Laidre et al. 2016.
- 23. COSEWIC, 3 December 2018 press release. https://www.newswire.ca/news-releases/species-deeply-rooted-in-canadian-culture-are-at-risk-701805822.html.
- 24. Anonymous 1968.
- 25. http://pbsg.npolar.no/en/status/pb-global-estimate.html.
- 26. http://pbsg.npolar.no/en/status/pb-global-estimate.html.
- 27. Laidre et al. 2016; Regehr et al. 2016; Wiig et al. 2015.
- 28. Stoeve et al. 207.
- 29. Amstrup et al. 2007; Durner et al. 2007; USGS 2007.
- 30. Atwood *et al.* 2016a; Regehr *et al.* 2016; Vongraven *et al.* 2012; Vongraven *et al.* 2013; but see Harris 2012.
- 31. Burns *et al.* 1975; DeMaster *et al.* 1980; Ramseier *et al.* 1975; Stirling *et al.* 1975a, 1975b, 1980, 1981, 1982, 1985, 1988, Stirling and Archibald 1977; Stirling and Lunn 1997; Stirling 1997, 2002.
- 32. Pagano et al. 2018; Rode et al. 2018; Harwood et al. 2012, 2016.

- 33. Chambellant et al. 2012; Crockford 2014; Ferguson et al. 2005; Vibe 1965, 1967.
- 34. Durner et al. 2018.
- 35. Harwood et al. 2012; Cherry et al. 2009; Pilfold et al. 2012, 2014.
- 36. Taylor et al. 2005, see also http://pbsg.npolar.no/en/status/populations/baffin-bay.html.
- 37. SWG 2016b; Obbard et al. 2010; York et al. 2016.
- 38. SWG 2016a.
- 39. Pers. Comm.
- 40. Stirling et al. 1980a; Stirling and Kiliaan 1980.
- 41. http://pbsg.npolar.no/en/status/populations/davis-strait.html.
- 42. Peacock et al. 2013.
- 43. Rode et al. 2012.
- 44. DFO 2012, 2014; Kovacs 2015.
- 45. https://www.canada.ca/en/environment-climate-change/services/biodiversity/maps-sub-populations-polar-bears-protected.html#_fig02.
- 46. Obbard et al. 2010; Taylor et al. 2006.
- 47. Stapleton et al. 2012.
- 48. http://pbsg.npolar.no/en/status/populations/foxe-basin.html.
- 49. Derocher and Stirling 1995; Wiig et al. 1995.
- 50. Regehr et al. 2007.
- 51. Lunn *et al.* 2016; Stapleton *et al.* 2014; Durner *et al.* 2018. See also http://pbsg.npolar.no/en/stat us/populations/western-hudson-bay.html. [accessed 27 January 2019]
- 52. Dyck et al.2017.
- 53. Dyck et al. 2017, pp. 3, 37.
- 54. Stirling and Derocher 2012; http://www.cbc.ca/news/multimedia/polar-bears-in-churchill-fa ce-bleak-future-researchers-warn-1.4380568. [2 November 2017, Nick Lunn]; http://www.upwort hy.com/a-scientist-who-has-studied-polar-bears-for-34-years-is-starting-to-get-really-worried [20 June 2017, Andrew Derocher]; https://uphere.ca/articles/he-speaks-polar-bears [1 February 2016, lan Stirling].
- 55. Rose, D. (30 December 2018): 'Why all you've been told about these polar bears could be WRONG.' https://www.dailymail.co.uk/news/article-6539067/Why-youve-told-polar-bears-WRONG-Inuits-different-story.html.
- 56. Nunavut Polar Bear Co-Management Plan 2018. Also https://www.highnorthnews.com/en/too-many-polar-bears.
- 57. Lunn et al. 1998; http://pbsg.npolar.no/en/status/populations/southern-hudson-bay.html.
- 58. Obbard et al. 2006, 2008.
- 59. Obbard et al. 2015, 2016.
- 60. Obbard *et al.* 2018; Durner *et al.* 2018. See also https://www.canada.ca/en/environment-climate -change/services/biodiversity/maps-sub-populations-polar-bears-protected.html#_fig02.
- 61. Aars et al. 2006, 2009.
- 62. Aars et al. 2009.
- 63. Aars et al. 2017, Table 3.
- 64. Aars et al. 2017.
- 65. Note that a frequent phrase used by the media, that 'polar bears outnumber people in Svalbard' or something similar, is quite wrong. It seems to have originated from a statement on the website of the Svalbard Tourism Board ('Visit Svalbard') that mistakenly equated the Barents Sea subpopulation region with the Svalbard study area.
- 66. Crockford 2017a.
- 67. http://polarview.met.no/.
- 68. Durner *et al.* 2018; See also http://pbsg.npolar.no/en/status/populations/barents-sea.html [accessed 27 Jan 2019].

- 69. Durner at al. 2018; See also http://pbsg.npolar.no/en/status/populations/barents-sea.html.
- 70. Matishov et al. 2014.
- 71. Wiig et al. 2015 supplement; Regehr et al. 2016.
- 72. Amstup et al. 2007; Crockford 2017a.
- 73. Durner *et al.* 2018; http://pbsg.npolar.no/en/status/populations/kara-sea.html [accessed 27 Jan 2019].
- 74. Derocher et al. 1998.
- 75. Aars et al. 2006.
- 76. SJC personal archive of online PBSG status table updates.
- 77. Durner *et al.* 2018; http://pbsg.npolar.no/en/status/populations/laptev-sea.html [accessed 27 Jan 2019].
- 78. Wiig et al. 2015 supplement; Regehr et al. 2016.
- 79. Durner et al. 2018; Stern and Laidre 2016.
- 80. Aars et al. 2006: 34; Belikov 1993; Wiig et al. 1995: 24.
- 81. Obbard et al. 2010.
- 82. SJC personal archive of online PBSG status table updates; Durner *et al.* 2018; http://pbsg.npolar. no/en/status/populations/chukchi-sea.html.
- 83. Wiig et al. 2015 supplement; Regehr et al. 2016.
- 84. Regehr et al. 2018: 2.
- 85. Regehr et al. 2018 supplementary data.
- 86. Derocher 1999; Derocher 2005; Ramsay and Stirling 1988; Derocher and Stirling 1995; Kolenosky and Prevett 1983; Stirling and Lunn 1997.
- 87. Rode et al. 2014; Rode et al. 2018b.
- 88. http://www.dailymail.co.uk/news/article-5110801/Polar-bears-scramble-mountain-feast-whale .html.
- 89. Ovsyanikov 2010; Ovsyanikov and Menyushina 2015.
- 90. AC SWG 2018; See also https://arctic.ru/environmental/20180220/719437.html.
- 91. Durner et al. 2006; Regehr et al. 2018.
- 92. Amstrup et al. 1986.
- 93. Amstrup et al. 2005; Durner et al. 2018.
- 94. Amstrup et al. 2007; Regehr et al. 2006; Regehr et al. 2010; Hunter et al. 2007, 2010.
- 95. Cherry et al. 2009; Harwood et al. 2012; Stirling 2002; Stirling et al. 2008.
- 96. Bromaghin et al. 2013; Bromaghin et al. 2015.
- 97. Durner et al. 2018; http://pbsg.npolar.no/en/status/populations/southern-beaufort-sea.html.
- 98. Durner et al. 2018; Joint Secretariate 2015.
- 99. Stirling et al. 2011.
- 100. Durner et al. 2018; http://pbsg.npolar.no/en/status/populations/northern-beaufort-sea.html.
- 101. https://www.canada.ca/en/environment-climate-change/services/biodiversity/maps-sub-populations-polar-bears-protected.html#_fig02.
- 102. Larsen 1972; Lunn et al. 2002.
- 103. SJC personal archive of online PBSG status table updates.
- 104. http://pbsg.npolar.no/en/status/pb-global-estimate.html [accessed 27 Jan 2019].
- 105. Wiig et al. 2015 supplement; Regehr et al. 2016.
- 106. http://www.cbc.ca/news/canada/north/east-greenland-polar-bears-1.4668180.
- 107. Laidre et al. 2018b.
- 108. http://arcticjournal.com/climate/773/hunters-5-polar-bears-0 [H. Martin, 10 July 2014].
- 109. http://pbsg.npolar.no/en/status/populations/arctic-basin.html.
- 110. Durner and Amstrup 1993; van Meurs and Splettstoesser 2003; Ovsyanikov 2010; Todd *et al.* 1992.
- 111. Arrigo et al. 2012; Gosselin et al. 1997; Lee and Whitledge 2005; but see Pomeroy 1997.

- 112. Obbard et al. 2010; SWG 2016; York et al. 2016.
- 113. SWG 2016 summary: 21; Taylor et al. 2008.
- 114. SWG 2016 summary: 14.
- 115. Durner et al. 2018; http://pbsg.npolar.no/en/status/populations/kane-basin.html.
- 116. Furnell and Schweinsburg 1984; Taylor et al. 2006.
- 117. Dyck 2016; Durner *et al.* 2018; http://pbsg.npolar.no/en/status/populations/mclintock-channel.html.
- 118. Taylor et al. 2002.
- 119. Pongracz 2014; Durner *et al.* 2018; http://pbsg.npolar.no/en/status/populations/viscount-melville-sound.html.
- 120. Vongraven and Peacock 2011.
- 121. Taylor et al. 2009.
- 122. Peacock et al. 2013; Taylor and Lee 1995.
- 123. Dyck 2017; Durner *et al.* 2018; http://pbsg.npolar.no/en/status/populations/gulf-of-boothia.h tml.
- 124. Lunn et al. 2002; Stirling et al. 1984; Taylor et al. 2008.
- 125. Honderich 2001.
- 126. Durner et al. 2018; http://pbsg.npolar.no/en/status/populations/lancaster-sound.html.
- 127. Taylor et al. 2008.
- 128. Durner et al. 2018; http://pbsg.npolar.no/en/status/populations/norwegian-bay.html.
- 129. Paetkau et al. 1999; Malenfant et al. 2016.
- 130. Amstrup et al. 2007; Folger 2018; Wang and Overland 2012.
- 131. https://www.canada.ca/en/environment-climate-change/services/biodiversity/maps-sub-populations-polar-bears-protected.html# fig02.
- 132. Bromaghin et al. 2015; Burns et al. 1975; Harwood et al. 2012; Crockford 2017a; Stirling 2008.
- 133. http://pbsg.npolar.no/en/status/status-table.html [accessed 27 Jan 2019].
- 134. Crockford 2018, note some errors in that version are corrected here.
- 135. Aars et al. 2017.
- 136. SWG 2016.
- 137. Dyck et al. 2017; Lunn et al. 2016; Regehr et al. 2007; Stapleton et al. 2014.
- 138. Amstrup et al. 2007, 2008; Wiig et a. 2015; Regehr et al. 2016.
- 139. This problem is expected to remain as more subpopulations are surveyed or resurveyed with newer methods.
- 140. Wiig et al. 2015; Regehr et al. 2016.
- 141. See also Crockford 2017a
- 142. https://www.washingtonpost.com/news/energy-environment/wp/2018/05/03/earths-atmosp here-just-crossed-another-troubling-climate-change-threshold/.
- 143. Perovich *et al.* 2018; Online at https://www.arctic.noaa.gov/Report-Card/Report-Card-2018/A rtMID/7878/ArticleID/780/Seanbsplce.
- 144. Walsh et al. 2017.
- 145. Durner et al. 2006; Garner et al. 1990; USFWS 2010; Peacock et al. 2013.
- 146. Perovich *et al.* 2018; https://climate.nasa.gov/news/2726/historic-low-sea-ice-in-the-bering-se a/ and https://uaf-iarc.org/2018/04/09/new-summary-available-on-bering-strait-winter-2018-sea-ice-conditions/ See also http://nsidc.org/arcticseaicenews/2018/04/2018-winter-arctic-sea-ice-bering-down/.
- 147. Brown *et al.* 2011; Wendler *et al.* 2014. See also http://nsidc.org/arcticseaicenews/2012/04/arc tic-sea-ice-enters-the-spring-melt-season/.
- 148. http://nsidc.org/arcticseaicenews/2017/04/another-record-but-a-somewhat-cooler-arctic-ocean/ and http://nsidc.org/arcticseaicenews/2018/04/2018-winter-arctic-sea-ice-bering-down/.
- 149. Aars 2018; See also http://www.mosj.no/en/fauna/marine/polar-bear.html.

- 150. https://www.theweathernetwork.com/news/articles/arctic-temperatures-spike-to-above-fre ezing-even-in-darkness-of-winter-may-be-warmer-in-days-ahead/96258 and https://www.washingtonpost.com/?utm_term=.5de2741ee391. and https://twitter.com/AEDerocher/status/96713352 1893507072.
- 151. Stroeve et al. 2007, Stroeve et al. 2014.
- 152. http://nsidc.org/arcticseaicenews/.
- 153. Obbard et al. 2016.
- 154. Atwood et al. 2016a; Durner et al. 2009; Lang et al. 2017.
- 155. SWG 2017.
- 156. Pagano et al. 2018.
- 157. DeMaster 1980; Bromaghin *et al.* 2015; Ramseier *et al.* 1975; Stirling 2002, Stirling and Lunn 1997; but see Rode *et al.* 2018a, 2018b.
- 158. Burns *et al.* 1975; Bromaghin *et al.* 2015; Cherry *et al.* 2009; DeMaster 1980; Harwood *et al.* 2012, 2015; Pilfold *et al.* 2012, 2015; Rode *et al.* 2010, 2014; Smith 1987; Stirling 1997, 2002; Stirling *et al.* 1975a, 1975b, 1980, 1981, 1982, 1985, 1988, 1993, 2008; Stirling and Lunn 1997.
- 159. https://news.nationalgeographic.com/2018/02/polar-bears-starve-melting-sea-ice-global-warming-study-beaufort-sea-environment/.
- 160. Crockford 2017a; Crockford and Geist 2018.
- 161. DeMaster 1980; Bromaghin et al. 2015; Ramseier et al. 1975; Stirling 2002, Stirling and Lunn 1997.
- 162. Crockford 2015; Derocher et al. 2004; Vongraven et al. 2012; Laidre et al. 2008.
- 163. Stirling et al. 1982: 21.
- 164. Amstrup et al. 2007; Durner et al. 2007, 2009; Pilfold et al. 2017; Pongracz and Derocher 2007.
- 165. Cronin et al. 2014; Vibe 1965, 1967.
- 166. Crockford 2012b.
- 167. https://www.thegwpf.com/was-the-younger-dryas-cooling-event-caused-by-cosmic-impact-after-all/.
- 168. Moore et al. 2017; Young et al. 1997.
- 169. Cronin and Cronin 2015; Sha et al. 2016; Stein et al. 2017b.
- 170. Regehr *et al.* 2016.
- 171. Stern and Laidre (2016) calculated similar metrics using a threshold of 50% ice cover, which is presumed to be ideal polar bear habitat, but the overall trends are the same.
- 172. Aars et al. 2017; Obbard et al. 2016.
- 173. 'Brian Keating: Polar bears in Churchill Manitoba' (13 November 2017, CBC Radio episode 300312418) http://www.cbc.ca/player/play/1095183939998; https://explore.org/livecams/polar-bears-international/polar-bear-lodge-cam#comment-4191075299; See also https://polarbearscience.com/2017/11/13/w-hudson-bay-freeze-up-one-of-earliest-since-1979-not-closer-to-average/ and http://polarbearscience.com/2018/11/10/w-hudson-bay-freeze-up-earlier-than-average-for-2nd-year-in-a-row-polar-bear-hunt-resumes/.
- 174. Stirling *et al.* 1999; Stirling and Parkinson 2006. See also https://www.cbc.ca/news2/backgroun d/polarbears/ and https://pubs.usgs.gov/fs/1997/fs113--97/.
- 175. 'Polar bears return to the ice' (10 November 2017, Polar Bears International), https://polarbears international.org/news/article-polar-bears/polar-bears-returning-to-the-ice/; 'Back on the sea ice!' (20 November 2018, Polar Bears International), https://polarbearsinternational.org/news/article-polar-bears/back-on-the-sea-ice/.
- 176. Castro de la Guardia et al. 2017; Cherry et al. 2013; Obbard et al. 2015, 2016.
- 177. According to the Town of Churchill, Polar Bear Stats from the Polar Bear Alert Program, there was enough ice to release all bears from the holding facility on 13 November; see also https://explore.org/livecams/polar-bears-international/polar-bear-lodge-cam#comment-4191075299.
- 178. Castro de la Guardia 2017.

- 179. https://polarbearsinternational.org/news/article-polar-bears/back-on-the-sea-ice/ and PB Alert Program Weekly Activity Report for the week of 12–18 November 2018, see the Town of Churchill Polar Bear Stats.
- 180. PB Alert Program Weekly Activity Report, author archive.
- 181. Castro de la Guardia et al. 2017; Lunn et al. 2016; Regehr et al. 2016; Stern and Laidre 2016.
- 182. https://polarbearsinternational.org/news/article-polar-bears/western-hudson-bay-polar-bear s/.
- 183. Obbard et al. 2016.
- 184. Brown et al. 2018: Thiemann et al. 2008.
- 185. Atwood *et al.* 2016b; Herreman and Peacock 2013; Miller *et al.* 2006; Miller *et al.* 2015; Rode *et al.* 2015; Rogers *et al.* 2015; See also http://www.dailymail.co.uk/news/article-5110801/Polar-bears-s cramble-mountain-feast-whale.html.
- 186. Laidre *et al.* 2018c; Stein *et al.* 2017a. See also https://www.nationalgeographic.com/environ ment/2018/10/polar-bears-eat-whale-meat-climate-change-sea-ice-loss/ and https://www.washin gton.edu/news/2018/10/09/polar-bears-gorged-on-whale-carcasses-to-survive-past-warm-period s-but-strategy-wont-suffice-as-climate-warms/ and http://polarbearscience.com/2018/10/10/new-paper-provides-no-evidence-that-polar-bears-ate-whale-carcasses-to-survive-eemian-interglacial /.
- 187. Nowak 2003.
- 188. Smith 1987; Smith and Hammill 1981; Smith et al. 1991.
- 189. Aars et al. 2017.
- 190. Burns 1970; Crockford *et al.* 2007; Crockford and Frederick 2011; Davis *et al.* 2008; Fedoseev 1975; Finley *et al.* 1983; Wiig *et al.* 1999.
- 191. Aars et al. 2017; Descamps et al. 2017; Fauchald et al. 2014.
- 192. Hammill and Smith 1991.
- 193. https://theconversation.com/in-the-path-of-the-polar-bears-what-its-like-to-be-an-arctic-sci entist-47060.
- 194. Amstrup 2003; Derocher *et al.* 2002; Durner and Amstrup 1996; Hammill and Smith 1991; Knudsen 1978; Pilfold *et al.* 2015; Stirling 1975; Stirling and Øritsland 1995.
- 195. Obbard et al. 2016; Whiteman et al. 2015.
- 196. Kelly et al. 2010; Cameron et al. 2010.
- 197. USFWS 2012a-b.
- 198. Lowry 2016; Kovacs 2016b.
- 199. Crawford et al. 2015; Rode et al. 2018b.
- 200. Crawford and Quakenbush 2013; USFWS 2012a-b.
- 201. DFO 2012, 2014; Kovacs 2015.
- 202. Stenson 2014; Stenson et al. 2015.
- 203. Sergeant 1991: 56.
- 204. http://vocm.com/news/dfo-to-count-harp-seal-population-near-nl-this-spring/.
- 205. Stenson 2014.
- 206. http://www.iucnredlist.org/details/6204/0 and Kovacs 2016a.
- 207. Lowry 2015; MacCracken et al. 2017; USFWS 2017.
- 208. https://www.biologicaldiversity.org/news/press_releases/2018/endangered-species-11--08-2018.php and https://www.staradvertiser.com/2018/10/13/breaking-news/alaska-federal-court-to-decide-if-pacific-walruses-should-be-listed-as-threatened-species/.
- 209. https://news.nationalgeographic.com/2017/12/polar-bear-starving-arctic-sea-ice-melt-climat e-change-spd/.
- 210. SWG 2016; Rode et al. 2018b.

- 211. Crockford 2018b; https://nationalpost.com/news/canada/what-everybody-got-wrong-about-that-viral-video-of-a-starving-polar-bear and https://www.theglobeandmail.com/opinion/is-fake-news-okay-if-the-cause-is-good/article37290997/.
- 212. National Geographic 2018. https://www.nationalgeographic.com/magazine/2018/08/explore-through-the-lens-starving-polar-bear-photo/ See also https://www.dailysabah.com/environment/2 018/08/05/national-geographic-admits-lying-to-its-readers-about-the-dying-polar-bear and https://www.dailytelegraph.com.au/blogs/tim-blair/bear-polacaust-not-happening-again-as-usual/news-story/5a50a7bc60febdc81d37d138edd2dc6a and https://www.dailymail.co.uk/news/article-601 8447/National-Geographic-admits-no-evidence-polar-bear-video-dying-climate-change.html.
- 213. Mittermeier 2018; https://www.nationalgeographic.com/magazine/2018/08/explore-through-the-lens-starving-polar-bear-photo/.
- 214. Obbard et al. 2016; Peacock et al. 2012; Rode et al. 2014, 2018b; SGW 2016.
- 215. Lunn et al. 2016: 1315; Stirling and Derocher 2012: 2697.
- 216. Obbard et al. 2015, 2016.
- 217. Derocher et al. 1992.
- 218. Obbard et al. 2018.
- 219. Derocher et al. 1992.
- 220. http://nsidc.org/arcticseaicenews/2017/04/another-record-but-a-somewhat-cooler-arctic-ocean/ and http://nsidc.org/arcticseaicenews/2018/04/2018-winter-arctic-sea-ice-bering-down/.
- 221. Aars 2018. http://www.mosj.no/en/fauna/marine/polar-bear.html.
- 222. Doupé et al. 2007; Pongracz et al. 2017.
- 223. Crockford 2018a; Sea also http://www.nunatsiaqonline.ca/stories/article/65674exotic_bear_h arvested_in_nunavut_was_a_blonde_grizzly/ and https://www.science101.com/polar-bears-and-grizzlies-have-created-the-pizzly-bear/.
- 224. https://www.nationalgeographic.com/magazine/2018/01/arctic-wildlife-sea-ice/ and https://www.newscientist.com/article/mg23731640--600-the-survivors-is-climate-change-really-killing-polar-bears/.
- 225. https://roaring.earth/when-species-collide-pizzlies-and-grolar-bears/.
- 226. Sonne 2010: 468.
- 227. Sonne et al. 2015.
- 228. Dietz *et al.* 2013a, 2013b; Gabrielson *et al.* 2015; McKinney *et al.* 2013; Sonne 2010; Sonne *et al.* 2015.
- 229. Liu *et al.* 2018; https://www.sciencedaily.com/releases/2018/12/181203115435.htm, https://www.cbc.ca/news/canada/north/polar-bear-contaminants-study-1.4935613.
- 230. Monnett and Gleason 2006; Pilfold et al. 2017.
- 231. Pilfold et al. 2017.
- 232. https://www.washingtonpost.com/news/speaking-of-science/wp/2016/04/21/melting-arct ic-ice-is-forcing-polar-bears-to-swim-for-more-than-a-week-without-rest/?utm_term=.392a416ffc dd.
- 233. Durner et al. 2011; reexamined by Griffen 2018.
- 234. Derocher and Stirling 1995.
- 235. Lone et al. 2018.
- 236. Stirling and van Meurs 2015; Lønø 1970.
- 237. Olson et al. 2017; Rode et al. 2018; Stern and Laidre 2016.
- 238. Rode *et al.* 2018a.
- 239. Bromaghin *et al.* 2015; Crockford 2017; Harwood *et al.* 2012, 2015, Nyugen *et al.* 2017; Stirling *et al.* 2008; Amstrup *et al.* 2006.
- 240. Atwood et al. 2016b; Olson 2017: 213.
- 241. Atwood etal. 2016b; Heereman and Peacock 2013; Rode et al. 2015; Rogers et al. 2015.

- 242. https://polarbearsinternational.org/news/article-polar-bears/arctic-national-wildlife-refuge/and https://www.nytimes.com/2018/12/03/us/alaska-oil-drilling-polar-bears.html and https://www.motherjones.com/environment/2018/12/anwr-polar-bears-trump/and https://polarbearsinternational.org/news/article-polar-bears/arctic-refuge-dens-at-risk/.
- 243. Amstrup 1993; Fischbach et al. 2007; Stirling and Andriashek 1992.
- 244. Amstrup and Gardner 1994; Garner et al. 1990.
- 245. Atwood et al. 2016b; Heereman and Peacock 2013; Miller et al. 2015; Rogers et al. 2015; Schliebe et al. 2008.
- 246. Amstrup and Gardner 1994; Stirling et al. 1977b.
- 247. In January 1975, an employee was mauled by a bear at the Imperial Oil exploration site. The bear was later shot and killed (*Montreal Gazette*, 8 January 1975: 'Man mauled by polar bear'). In August 2011, a bear was shot by a security guard at a BP oil field, see https://polarbearsinternational.org/news/article-polar-bears/polar-bear-death-at-oil-field-investigated/.
- 248. https://www.epmag.com/prudhoe-bay-once-lifetime-discovery-779816.
- 249. National Research Council 2003, pp 103–104; Fischbach et al. 2007.
- 250. Amstrup 1993.
- 251. Truett 1993.
- 252. Obbard et al. 2015; Stapleton et al. 2016; SWG 2016: 316, 325.
- 253. Regehr et al. 2018.
- 254. Regehr et al. 2018 supplementary data.
- 255. Derocher 1999; Derocher 2005; Ramsay and Stirling 1988; Derocher and Stirling 1995; Kolenosky and Prevett 1983; Stirling and Lunn 1997.
- 256. Polar bears in peril: the bleak future of Churchill bears, *The National*, CBC, 3 December 2018 https://www.cbc.ca/news/thenational/polar-bears-in-peril-the-bleak-future-of-the-churchill-bears-in-depth-1.4931279.
- 257. https://polarbearsinternational.org/news/article-research/triplets-in-churchill and https://www.churchillwild.com/polar-bear-triplets-highlight-summer-at-seal-river-heritage-lodge.
- 258. Aars 2015, 2018; Aars *et al.* 2017; Barr 1995; Chernova *et al.* 2014; Derocher *et al.* 2002; Descamps *et al.* 2017; Durner *et al.* 2018; Fauchald *et al.* 2014; Larsen 1972; Wiig 1998.
- 259. Escajeda et al. 2018.
- 260. Rode et al. 2018a; Olsen et al. 2017.
- 261. Laidre et al. 2018a.
- 262. DFO 2012; Laidre and Stern 2016; Sergeant 1976.
- 263. Burns et al. 1975; Ramseier et al. 1975; Smith and Stirling 1978; Stirling et al. 1975a, b.
- 264. Vibe 1965, 1967.
- 265. Atwood *et al.* 2016b; Herreman and Peacock 2013; McKinney *et al.* 2017a; Miller *et al.* 2006; Rode *et al.* 2015; Rogers *et al.* 2015.
- 266. Rode et al. 2015.
- 267. Derocher *et al.* 2000; Iles *et al.* 2013; Iverson *et al.* 2014; Gormezano and Rockwell 2013a, 2013b; Tartu *et al.* 2016.
- 268. Johnson et al. 2017.
- 269. Durner and Amstrup 1995.
- 270. Peacock et al. 2015; Malefant et al. 2016.
- 271. Paetkau et al. 1999.
- 272. Stirling et al. 1981; Stirling 1997; Taylor et al. 2001.
- 273. Taylor et al. 2001: 704.
- 274. Lindqvist et al. 2010; Miller et al. 2012.
- 275. Cronin et al. 2014.
- 276. https://www.adn.com/our-alaska/article/dna-study-pushes-back-date-divergence-polar-brown-bears/2014/04/01/.

- 277. Cronin and Cronin 2015.
- 278. Crockford 2012, 2014.
- 279. Abbitt and Scott 2001.
- 280. Cox 2018; see also https://www.adn.com/our-alaska/article/dna-study-pushes-back-date-dive rgence-polar-brown-bears/2014/04/01/.
- 281. Aguillar et al. 2004; Hoelzel et al. 1993; Frasier et al. 2013; Kaeffer et al. 2007; Lehman 1998:R723–
- 724; Lindqvist et al. 2010; Weber et al. 2004.
- 282. Wilder et al. 2017.
- 283. Oddly, no supplementary data is provided to show which records of attacks were included in the study, and no information is provided about how to access the database.
- 284. e.g. https://www.adn.com/arctic/2017/07/11/as-sea-ice-gets-scarcer-polar-bear-attacks-on-people-become-more-frequent/.
- 285. Stirling 1974.
- 286. Anonymous 1976: 11.
- 287. Fleck and Herrero 1988; Gjertz *et al.* 1993; Gjertz and Persen 1987; International Human-Bear Conflicts Workshop 2009; Stenhouse *et al.* 1988.
- 288. Crockford 2015c; http://www.pressherald.com/2013/09/02/bear-attack-victim-thought-dude-youre-going-to-die_2013--09--02/.
- 289. Truett 1993.
- 290. http://www.dailymail.co.uk/news/article-2684735/l-tried-gouge-polar-bears-eyes-Trip-leader-Norway-expedition-Eton-schoolboy-tragically-killed-tells-horror-night-time-attack.html.
- 291. http://icepeople.net/2017/01/17/alert-polar-bear-tracks-spotted-at-unis-early-tuesday-morning-storm-making-monitoring-animals-difficult/.
- 292. Aars 2018, Aars et al. 2017; Derocher et al. 2011.
- 293. http://www.newsinenglish.no/2018/03/27/polar-bears-return-to-an-arctic-island/.
- 294. http://norwaytoday.info/news/polar-bear-broke-warehouse-building-hotel-svalbard/ and https://www.basecampexplorer.com/stories/spitsbergen/waking-up-at-isfjord-radio-with-a-special-kind-of-drop-in-guest/.
- 295. http://www.cbc.ca/news/canada/north/polar-bear-inukjuak-quebec-cabin-1.4004735.
- 296. Amstrup 2003.
- 297. http://www.nunatsiaqonline.ca/stories/article/65674nunavik_community_receives_some_u nwelcome_guests/.
- 298. http://polarbearscience.com/2018/03/07/polar-bear-ashore-in-puvirnituq-ne-hudson-bay-over-the-weekend/.
- 299. https://polarbearscience.com/2017/04/22/sea-ice-off-newfoundland-thickest-ever-yet-anoth er-polar-bear-comes-ashore/ and https://polarbearscience.com/2017/04/03/east-coast-crawling-with-polar-bears-since-early-march-thanks-to-the-pack-ice/.
- 300. http://www.cbc.ca/news/canada/newfoundland-labrador/ice-north-east-coast-newfoundland-canadian-coast-guard-1.4131418.
- 301. http://www.thestar.com/news/canada/2012/04/06/polar_bear_encounters_on_the_rise_in_newfoundland_and_labrador.html.
- 302. http://www.cbc.ca/news/canada/newfoundland-labrador/pack-ice-polar-bears-1.4065930.
- 303. Packard 1886; Stirling and Kiliaan 1980; Smith et al. 1975.
- 304. http://www.cbc.ca/news/canada/newfoundland-labrador/polar-bear-roaming-around-st-lunaire-griquet-1.4564520.
- 305. http://www.lportepilot.ca/news/regional/polar-bear-spotted-in-elliston-192130/.
- 306. http://www.cbc.ca/news/canada/newfoundland-labrador/polar-bear-red-bay-labrador-1.456 9025.
- 307. http://www.northernpen.ca/news/polar-bear-sightings-continue-194734/.
- 308. http://www.thetelegram.com/news/local/polar-bear-sighting-on-fogo-island-193316/.

- 309. http://vocm.com/news/polar-bear-sighting-in-bonavista-north/.
- 310. https://www.ctvnews.ca/canada/polar-bear-hitches-ride-on-iceberg-visits-coastal-newfound land-town-1.3968600.
- 311. http://www.thewesternstar.com/news/polar-bears-late-june-visits-to-st-anthony-unusual-2 23309/.
- 312. http://www.theaurora.ca/news/polar-bear-removed-from-makkovik-224262/.
- 313. Honderich 1991.
- 314. Peacock et al. 2013; Durner et al. 2018.
- 315. Kovacs 2015; DFO 2012, 2014; Stenson 2014; https://www.theguardian.com/world/2018/may/24/canada-polar-bears-labrador-rigolet-seal-hunt.
- 316. Clark 2003; Wilder et al. 2017.
- 317. Stirling *et al.* 1977a; Kearney 1989; https://www.cbc.ca/news/canada/north/polar-bear-mana gement-arviat-1.4904164.
- 318. http://cphpost.dk/news/polar-bear-attacks-helicopter-in-greenland.html and https://www.na tionalgeographic.com/environment/2018/07/polar-bears-summit-station-greenland-ice-sheet-ne ws/ and https://nunavutnews.com/nunavut-news/rankin-man-shoots-marauding-polar-bear/ and http://polarbearscience.com/2018/11/07/polar-bears-waiting-for-ice-on-russian-coast-of-chukchisea-threaten-village-residents/.
- 319. http://nunatsiaq.com/stories/article/65674polar_bears_involved_in_naujaat_attack_were_all healthy gn says/.
- 320. http://www.nunatsiaqonline.ca/archives/nunavut990730/nvt90716_01.html.
- 321. Derocher and Stirling 1992; Stirling and Lunn 1997; Stirling et al. 1999.
- 322. Fleck and Herrero 1988; Gjertz et al. 1993; Herrero and Fleck 1990; Stenhouse et al. 1988; Truett 1993; Wilder et al. 2017.
- 323. Stirling *et al.* 2004; see also Town of Churchill, Polar Bear Stats from the Polar Bear Alert Program and http://polarbearscience.com/2018/07/19/new-information-on-the-fatal-polar-bear-attack-at-arviat-western-hudson-bay/ and https://twitter.com/AEDerocher/status/887035084326305792.
- 324. http://polarbearscience.com/2018/07/19/new-information-on-the-fatal-polar-bear-attack-at-arviat-western-hudson-bay/.
- 325. http://nunatsiaq.com/stories/article/65674nunavut_wildlife_officials_investigate_illegal_pol ar bear deaths/.
- 326. https://nunavutnews.com/nunavut-news/naujaat-man-mauled-to-death-by-polar-bear/ and https://www.cbc.ca/news/canada/north/polar-bear-kimmirut-nunavut-death-1.4803481.
- 327. Fleck and Herraro 1988; Herraro and Fleck 1990; Wilder et al. 2017.
- 328. Herraro and Fleck 1990.
- 329. Rose 2018; Dickie 2018; see also https://globalnews.ca/news/4331445/sea-ice-polar-bear-kills-father/ and http://blogs.discovermagazine.com/d-brief/2018/08/03/declining-sea-ice-may-be-driving-an-uptick-in-polar-bear-encounters/#.XFyLUKByiUk and http://nunatsiaq.com/stories/article/65 674anger_and_grief_hit_nunavut_community_following_polar_bear_attack/.
- 330. Regehr et al. 2007.
- 331. http://www.seatrade-cruise.com/news/news-headlines/bremen-guard-in-stable-condition-a fter-polar-bear-shot-dead-in-spitsbergen-attack.html.
- 332. https://www.washingtonpost.com/news/morning-mix/wp/2018/07/30/killing-of-polar-bear-that-attacked-cruise-employee-on-remote-arctic-island-sparks-debate/.
- 333. https://www.nbcnews.com/science/environment/did-cruise-ship-guards-have-kill-polar-bear-experts-say-n895796.
- 334. For example, see https://www.telegraph.co.uk/news/2018/07/30/polar-bear-shooting-tells-us-everything-wrong-selfie-driven/ and https://abcnews.go.com/International/polar-bears-death-raises-questions-sustainable-tourism-arctic/story?id=56936004. and https://www.tvnz.co.nz/one-news/world/morons-outrage-over-polar-bear-shot-and-killed-cruise-company-guard.

- 335. https://www.cbc.ca/news/canada/north/polar-bear-management-arviat-1.4904164. and http s://www.dailymail.co.uk/news/article-6539067/Why-youve-told-polar-bears-WRONG-Inuits-different-story.html.
- 336. https://www.cbc.ca/news/canada/north/polar-bear-management-arviat-1.4904164 and https://www.theguardian.com/world/2018/nov/13/polar-bear-numbers-canadian-arctic-inuit-controver sial-report and https://nunavutnews.com/nunavut-news/inuit-western-science-far-apart-on-polar-bear-issues/ and https://nunatsiaq.com/stories/article/meet-our-newsmaker-of-the-year-the-polar-bear/.
- 337. Nunavut Polar Bear Co-Management Plan Draft, November 2018.
- 338. Crockford 2017; Crockford and Geist 2018.
- 339. Folger 2018; Overland and Wang 2013; Wang and Overland 2012; see also Barnhart et al. 2015.
- 340. Regehr et al. 2016; Stern and Laidre 2016.
- 341. Nunavut Polar Bear Co-Management Plan Draft, November 2018; https://www.theguardian.com/world/2018/nov/13/polar-bear-numbers-canadian-arctic-inuit-controversial-report and https://nunavutnews.com/nunavut-news/inuit-western-science-far-apart-on-polar-bear-issues/ and https://e360.yale.edu/features/as-polar-bear-attacks-increase-in-warming-arctic-a-search-for-solutions. 342. Peacock *et al.* 2011.
- 343. Harvey *et al.* 2018; Rajan and Tol 2018; https://polarbearsinternational.org/news/article-pol ar-bears/western-hudson-bay-polar-bears/ and https://www.cbc.ca/news/thenational/polar-bears-in-peril-the-bleak-future-of-the-churchill-bears-in-depth-1.4931279 and https://www.theguardian.com/environment/2018/nov/23/slow-arctic-freeze-raises-risk-of-polar-bear-extinction-say-scientists.
- 344. https://nunatsiag.com/stories/article/meet-our-newsmaker-of-the-year-the-polar-bear/.
- 345. 10/13 Canadian polar bear subpopulations are under partial or complete management control of the Nunavut government include Foxe Basin, Davis Strait, Baffin Bay, Kane Basin, Norwegian Bay, M'Clintock Channel, Gulf of Boothia, Lancaster Sound, and Western Hudson Bay. 346. Cox 2018.

Bibliography

Aars, J. 2015. *Research on polar bears at Norwegian Polar Institute*. Online seminar ('webinar'), January 14.

Aars, J. 2018. Population changes in polar bears: protected, but quickly losing habitat. Fram Forum Newsletter 2018. Fram Centre, Tromso.

Aars, J., et al. 2006. Polar Bears: Proceedings of the 14th Working Meeting of the IUCN/SSC Polar Bear Specialist Group, Seattle, Washington, 20–24 June 2005. Occasional Paper of the IUCN Species Survival Commission 32. IUCN, Gland, Switzerland.

Aars, J., et al. 2009. Estimating the Barents Sea polar bear subpopulation. *Marine Mammal Science* 25: 35–52.

Aars, J., et al. 2017. The number and distribution of polar bears in the western Barents Sea, *Polar Research* 36: 1, 1374125.

ACIA 2005. Arctic Climate Impact Assessment: Scientific Report. Cambridge University Press.

AC SWG 2018. Chukchi–Alaska polar bear population demographic parameter estimation. Eric Regehr, Scientific Working Group (SWG. Report of the Proceedings of the 10th meeting of the Russian-American Commission on Polar Bears, 27–28 July 2018). Published 30 July 2018. US Fish and Wildlife Service. https://www.fws.gov/alaska/fisheries/mmm/polarbear/bilateral.htm.

Amstrup, S.C. 1993. Human disturbances of denning polar bears in Alaska. *Arctic* 46: 246–250.

Amstrup, S.C. 2003. Polar bear (*Ursus maritimus*). In *Wild Mammals of North America*, G.A. Feldhamer, B.C. Thompson and J.A. Chapman (eds), pp. 587–610. Johns Hopkins University Press, Baltimore.

Amstrup, S.C. 2011. Polar bears and climate change: certainties, uncertainties, and hope in a warming world. Pgs. 11–20 in R.T. Watson, T.J. Cade, M. Fuller, G. Hunt, and E. Potapov (eds.), *Gyrfalcons and Ptarmigan in a Changing World, Volume 1*. The Peregrine Fund, Boise, Idaho.

Amstrup, S.C. and Durner, G.M. 1995. Survival rates of radio-collared female polar bears and their dependent young. *Canadian Journal of Zoology* 73: 1312–1322.

Amstrup, S.C. and Gardner, C. 1994. Polar bear maternity denning in the Beaufort Sea. *The Journal of Wildlife Management* 58: 1–10.

Amstrup, S.C., et al. 1986. Past and present status of polar bears in Alaska. Wildlife Society Bulletin 14: 241–254.

Amstrup, S.C., *et al.* 2005. Allocating harvests among polar bear stocks in the Beaufort Sea. *Arctic* 58: 247–259.

Amstrup, S.C., *et al.* 2006. Recent observations of intraspecific predation and cannibalism among polar bears in the Southern Beaufort Sea. *Polar Biology* 29: 997–1002.

Amstrup, S.C., *et al.* 2007. Forecasting the rangewide status of polar bears at selected times in the 21st century. Administrative Report, US Geological Survey. Reston, Virginia.

Amstrup, S.C., et al. 2008. A Bayesian network modeling approach to forecasting the 21st century worldwide status of polar bears. pp. 213–268 in *Arctic Sea Ice Decline: Observations, Projections, Mechanisms, and Implications,* E.T. DeWeaver, C.M. Bitz, and L.B. Tremblay (eds.). Geophysical Monograph 180. American Geophysical Union, Washington, D.C.

Amstrup, S.C., et al. 2010. Greenhouse gas mitigation can reduce sea-ice loss and increase polar bear persistence. *Nature* 468: 955–958.

Andersen, M. and Aars, J. 2016. Barents Sea polar bears (*Ursus maritimus*): population biology and anthropegenic threats. *Polar Research* 35: 26029.

Andersen, M., et al. 2012. Polar bear (Ursus maritimus) maternity den distribution in Svalbard, Norway. *Polar Biology* 35: 499–508.

Anonymous. 1968. Proceedings of the First International Scientific Meeting on the Polar Bear, 6–10 September 1965 at Fairbanks, Alaska. U.S. Dept. of the Interior (Resource Publication 16) and the University of Alaska (International Conference Proceedings Series, No. 1). http://pbsg.npolar.no/en/meetings/ Anonymous. 1976. Polar Bears: Proceedings of the 5th meeting of the Polar Bear Specialist Group IUCN/SSC, 3–5 December, 1974, Le Manoir, St. Prex, Switzerland. Gland, Switzerland IUCN. http://pbsg.npolar.no/en/meetings/.

Anonymous. 1985. Polar Bears: Proceedings of the 8th meeting of the Polar Bear Specialist Group IUCN/SSC, 15–19 January, 1981, Oslo, Norway. Gland, Switzerland and Cambridge UK, IUCN. http://pbsg.npolar.no/en/meetings/.

Arrigo, K.R., et al. 2012. Massive phytoplankton blooms under Arctic sea ice. *Science* 336: 1408.

Atwood, T.C., et al. 2016a. Forecasting the relative influence of environmental and anthropogenic stressors on polar bears. *Ecosphere* 7(6): e01370.

Atwood, T.C., et al. 2016b. Rapid Environmental Change Drives Increased Land Use by an Arctic Marine Predator. PLoS ONE 11(6): e0155932.

Barnhart, K.R., et al. 2016. Mapping the future expansion of Arctic open water. *Nature Climate Change* 6: 280–285.

Barr, S. 1995. Franz Josef Land. Oslo: Norwegian Polar Institute.

Bergen, S., et al. 2007. Predicting movements of female polar bears between summer sea ice foraging habitats and terrestrial denning habitats of Alaska in the 21st century: proposed methodology and pilot assessment. US Geological Survey.

Boveng, P.L., et al. 2008. Status review of the ribbon seal (*Histriophoca fasciata*). NOAA Technical Memorandum NMFS-AFSC-191.Boveng, P.L., et al. 2009. Status review of the spotted seal (Phoca largha). NOAA Technical Memorandum NMFS-AFSC-200.

Bromaghin, J.F., et al. 2013. Plausible combinations: An improved method to evaluate the covariate structure of Cormack-Jolly-Seber mark-recapture models. *Open Journal of Ecology* 3: 11–22.

Bromaghin, J.F., et al. 2015. Polar bear population dynamics in the Southern Beaufort Sea during a period of sea ice decline. *Ecological Applications* 25(3): 634–651.

Brown, T.A., *et al.* 2018. High contribuitions of sea ice derived carbon in polar bear (Ursus maritimus) tissue. *PLoS One* 13(1): e0191631.

Brown, Z.W., et al. 2011. A reassessment of primary production and environmental change in the Bering Sea. *Journal of Geophysical Research* 116: C08014.

Burns, J.J. 1970. Remarks on the distribution and natural history of pagophilic pinnipeds in the Bering and Chukchi Seas. *Journal of Mammalogy* 51(3): 445–454.

Burns, J.J., et al. 1975. The relationships of marine mammal distributions, densities, and activities to sea ice conditions (Quarterly report for quarter ending September 30, 1975, projects #248 and 249). *In* Environmental Assessment of the Alaskan Continental Shelf, Principal Investigators' Reports, July-September 1975, Volume 1. NOAA Environmental Research Laboratories, Boulder, Colorado. pp. 77–78.

Cameron, M.F., et al. 2010. Status review of the bearded seal (*Erignatha barbatus*). NOAA Technical Memorandum NMFS-AFSC-211.

Castro de la Guardia, L., et al. 2017. Sea ice cycle in western Hudson Bay, Canada, from a polar bear perspective. *Marine Ecology Progress Series* 564: 225–233.

Chambellant, M., et al. 2012. Temporal variations in Hudson Bay ringed seal (*Phoca hispida*) life-history parameters in relation to environment. *Journal of Mammalogy* 93: 267–281.

Chernova NV, et al. 2014. Franz Josef Land: extreme northern outpost for Arctic fishes. *PeerJ* 2:e692 https://peerj.com/articles/692/.

Cherry, S.G., et al. 2009. Fasting physiology of polar bears in relation to environmental change and breeding behavior in the Beaufort Sea. *Polar Biology* 32: 383–391.

Cherry, S.G., et al. 2013. Migration phenology and seasonal fidelity of an Arctic marine predator in relation to sea ice dynamics. *Journal of Animal Ecology* 82: 912–921.

Cherry, S.G., et al. 2016. Habitat-mediated timing of migration in polar bears: an individual perspective. Ecology and Evolution 6(14): 5032–5042.

Clark, D. 2003. Polar bear-human interactions in Canadian National Parks, 1986–2000. *Ursus* 14: 65–71.

Clarkson, P.L. and Irish, D. 1991. Den collapse kills female polar bear and two newborn cubs. *Arctic* 44: 83–84.

Collins, H.M. and Evans, R.J. 2002. The Third Wave of Science Studies: Studies of Expertise and Experience. *Social Studies of Sciences* 32(2): 235–296.

Collins, H.M. and Evans, R. 2007. Rethinking Expertise. University of Chicago Press.

COSEWIC. 2012. COSEWIC assessment and status report on the Grizzly Bear *Ursus arctos* in Canada. *Committee on the Status of Endangered Wildlife in Canada*. Ottawa.

Cox, D. 2018. 'It will take more than bear chow to keep the animals alive in the wild.' NBC News, 26 February. https://www.nbcnews.com/mach/science/scientists-hatch-bold-plan-save-polar-bears-ncna851356.

Crawford, J. and Quakenbush, L. 2013. *Ringed seals and climate change: early predictions versus recent observations in Alaska*. Oral presentation by Justin Crawford, 28th Lowell Wakefield Fisheries Symposium, March 26–29. Anchorage, AK. http://seagrant.uaf.edu/conferences/2013/wakefield-arctic-ecosystems/program.php.

Crawford, J.A., *et al.* 2015. A comparison of ringed and bearded seal diet, condition and productivity between historical (1975–1984) and recent (2003–2012) periods in the Alaskan Bering and Chukchi seas. *Progress in Oceanography* 136: 133–150.

Crockford, S.J. 1997a. Osteometry of Makah and Coast Salish Dogs, Archaeology Press #22, Simon Fraser University, Burnaby, B.C.

Crockford, S.J. 1997b. Archaeological evidence of large northern bluefin tuna, *Thunnus thynnus*, in coastal waters of British Columbia and northern Washington. *Fishery Bulletin* 95: 11–24.

Crockford, S.J. (ed.) 2000. *Dogs Through Time: An Archaeological Perspective*. Proceedings of the 1st ICAZ Symposium on the History of the Domestic Dog. Oxford, British Archaeological Reports (B.A.R.), Archaeopress S889.

Crockford, S.J. 2002. Animal domestication and heterochronic speciation: the role of thyroid hormone. pp. 122–153. *In*: N. Minugh-Purvis and K. McNamara (eds.) *Human Evolution Through Developmental Change*. Baltimore, Johns Hopkins University Press.

Crockford, S.J. 2003a. Commentary: Thyroid hormones in Neanderthal evolution: A natural or a pathological role? *Geographical Review* 92(1): 73–88.

Crockford, S.J. 2003b. Thyroid hormone phenotypes and hominid evolution: a new paradigm implicates pulsatile thyroid hormone secretion in speciation and adaptation changes. *International Journal of Comparative Biochemistry and Physiology Part A* 135(1): 105–129.

Crockford, S.J. 2004. Animal Domestication and Vertebrate Speciation: A Paradigm for the Origin of Species. Ph.D. dissertation. University of Victoria, Canada.

Crockford, S.J. 2006. *Rhythms of Life: Thyroid Hormone and the Origin of Species*. Trafford, Victoria.

Crockford, S.J. 2008a. *Some Things We Know – and Don't Know – About Polar Bears*. Science and Public Policy Institute (SPPI).

Crockford, S.J. 2008b. Be careful what you ask for: archaeozoological evidence of mid-Holocene climate change in the Bering Sea and implications for the origins of Arctic Thule. In *Islands of Inquiry: Colonisation, Seafaring and the Archaeology of Maritime Landscapes,* 113–131. G. Clark, F. Leach and S. O'Connor (eds.). Terra Australis 29 ANU EPress, Canberra.

Crockford, S.J. 2009. Evolutionary roots of iodine and thyroid hormones in cell-cell signaling. *Integrative and Comparative Biology* 49: 155–166.

Crockford, S.J. 2012a. A History of Polar Bears, Ringed Seals, and other Arctic and North Pacific Marine Mammals over the Last 200,000 Years. A report Prepared for The State of Alaska Department of Commerce, Community and Economic Development and The University of Alaska Fairbanks. Pacific Identifications Inc., Victoria, B.C.

Crockford, S.J. 2012b. *Annotated Map of Ancient Polar Bear Remains of the World*. Spotted Cow Presentations Inc., Victoria, British Columbia. Available at http://polarbearscience/ref erences/.

Crockford, S.J. 2014a. On the Beach: Walrus Haulouts are Nothing New. *Global Warming Policy Foundation Briefing Paper 11*. http://www.thegwpf.org/susan-crockford-on-the-beach-2/.

Crockford, S.J. 2014b. The Walrus Fuss: Walrus Haulouts are Nothing New http://www.thegwpf.org/gwpftv/?tubepress_item=cwaAwsS2OOY&tubepress_page=2

Crockford, S.J. 2014c. Healthy Polar Bears, Less than Healthy Science. Global Warming Policy Foundation Note 10. London.

Crockford, S.J. 2015a. Twenty Good Reasons not to Worry about Polar Bears. Global Warming Policy Foundation Briefing Paper 14. London.

Crockford, S.J. 2015b. The Arctic Fallacy: Sea Ice Stability and the Polar Bear. Global Warming Policy Foundation Briefing Paper 16. London. Available at http://www.thegwpf.org/susan-crockford-the-arctic-fallacy-2/.

Crockford, S.J. 2015c. A harrowing encounter: Polar bear vs. lawyer in Labrador. *Range Magazine* Spring issue, pp. 42–43.

Crockford, S. 2016. Prehistoric mountain goat Oreamnos americanus mother lode near Prince Rupert, British Columbia and implications for the manufacture of high-status ceremonial goods. Journal of Island and Coastal Archaeology.

Crockford, S. 2017a. Testing the hypothesis that routine sea ice coverage of 3–5 million km² results in a greater than 30% decline in population size of polar bears (Ursus maritimus). *PeerJ Preprints* 2 March 2017.

Crockford, S. 2017b. *Polar Bear Scare Unmasked: The Saga of a Toppled Global Warming Icon*. Youtube video, February, Global Warming Policy Foundation http://www.thegwpf.org/gwpftv/?tubepress_item=z6bcCTFnGZ0.

Crockford, S. 2017c. *The Death of a Climate Icon*. Youtube video, August, Global Warming Policy Foundation http://www.thegwpf.org/gwpftv/?tubepress_item=XCzwFall8OQ.

Crockford S.J. 2017d. Twenty good reasons not to worry about polar bears: an update. *Global Warming Policy Foundation Briefing Paper 28*.

Crockford, S.J. 2017e. *Polar Bears: Outstanding Survivors of Climate Change*. Amazon CreateSpace https://www.amazon.com/dp/1541139712/.

Crockford, S.J. 2018a. State of the Polar Bear Report 2017. Report 29, Global Warming Policy Foundation.

Crockford, S. and Frederick, G. 2007. Sea Ice Expansion in the Bering Sea during the Neoglacial: Evidence from Archaeozoology. *The Holocene* 17: 699–706.

Crockford, S.J. and Frederick, G. 2011. Neoglacial sea ice and life history flexibility in ringed and fur seals. pp. 65–91. In, T. Braje and R. Torrey, eds. *Human and Marine Ecosystems: Archaeology and Historical Ecology of Northeastern Pacific Seals, Sea Lions, and Sea Otters*. U. California Press, LA.

Crockford, S.J. and Kuzmin, Y.V. 2012. Comments on Germonpré et al., *Journal of Archae-ological Science* 36, 2009 'Fossil dogs and wolves from Palaeolithic sites in Belgium, the Ukraine and Russia: osteometry, ancient DNA and stable isotopes', and Germonpré, Lázki čková-Galetová, and Sablin, *Journal of Archaeological Science* 39, 2012 'Palaeolithic dog skulls at the Gravettian Předmostí site, the Czech Republic'. *Journal of Archaeological Science* 39: 2797–2801.

Crockford, S.J., et al. 1997. A humerus story: albatross element distribution from two Northwest Coast sites, North America. *International Journal of Osteoarchaeology* 7: 378.1–5

Crockford, S.J., et al. 2011. Pre-contact dogs from the Prince of Wales archipelago, Alaska. *Alaska Journal of Anthropology* 9(1): 49–64.

Cronin, T.M. and Cronin, M.A. 2015. Biological response to climate change in the Arctic Ocean: the view from the past. *Arktos* 1: 1–18.

Cronin, M.A., et al. 2014. Molecular phylogeny and SNP variation of polar bears (*Ursus maritimus*), brown bears (*U. arctos*), and black bears (*U. americanus*) derived from genome sequences. *Journal of Heredity* 105: 312–323.

Davis, C.S., et al. 2008. Population structure of ice-breeding seals. *Molecular Ecology* 17: 3078–3094.

DeMaster, D.P., et al. 1980. A multiple mark and recapture estimate applied to polar bears. *Canadian Journal of Zoology* 58: 633–638.

Department of Fisheries and Oceans Canada (DFO) 2012. *Current status of Northwest Atlantic harp seals (Pagophilus groenlandicus)*. Science Advisory Report 2011/070.

Department of Fisheries and Oceans Canada (DFO) 2014. *Status of Northwest Atlantic harp seals, (Pagophilus groenlandicus)*. DFO Can. Sci. Advis. Sec. Sci. Advis. Rep. 2014/011.

Derocher, A.E. 1999. Latitudinal variation in litter size of polar bears: ecology or methodology? *Polar Biology* 22: 350–356.

Derocher 2005. Population ecology of polar bears at Svalbard, Norway. *Population Ecology* 47: 267–275.

Derocher, A.E. and Stirling, I. 1995. Temporal variation in reproduction and body mass of polar bears in western Hudson Bay. *Canadian Journal of Zoology* 73: 1657–1665.

Derocher, A.E. and Wiig, Ø. 1999. Infanticide and cannibalism of juvenile polar bears (*Ursus maritimus*) in Svalbard. *Arctic* 52: 307–310.

Derocher, A.E., *et al.* (eds.) 1998. Polar Bears: Proceedings of the 12th meeting of the Polar Bear Specialist Group IUCN/SSC, 3–7 February, 1997, Oslo, Norway. Gland, Switzerland and Cambridge UK, IUCN.

Derocher, A.E., et al. 2000. Predation of Svalbard reindeer by polar bears. *Polar Biology* 23: 675–678.

Derocher, A.E., Wiig, Ø., and Andersen, M. 2002. Diet composition of polar bears in Svalbard and the western Barents Sea. *Polar Biology* 25(6): 448–452.

Derocher, A.E., et al. 2004. Polar bears in a warming climate. *Integrative and Comparative Biology* 44: 163–176.

Descamps, S., et al. 2017. Climate change impacts on wildlife in a High Arctic archipelago – Svalbard, Norway. *Global Change Biology* 23: 490–502.

Dietz, R., et al. 2013a. Three decades (1983–2010) of contaminant trends in East Greenland polar bears (*Ursus maritimus*). Part 1: Legacy organochlorine contaminants. *Environment International* 59: 485–493.

Dietz, R., et al. 2013b. Three decades (1984–2010) of contaminant trends in East Greenland polar bears (*Ursus maritimus*): Part 2 Brominated flame retardants. *Environment International* 59: 494–500.

Doupé, J.P., *et al.* 2007. Most northerly observation of a grizzly bear (*Ursus arctos*) in Canada: photographic and DNA evidence from Melville Island, Northwest Territories. *Arctic* 60: 271–276.

Durner, G.M., and Amstrup, S.C. 1995. Movements of a polar bear from northern Alaska to northern Greenland. *Arctic* 48(4): 338–341.

Durner, G.M. and Amstrup, S.C. 1996. Mass and body-dimension relationships of polar bears in northern Alaska. *Wildlife Society Bulletin* 24(3): 480–484.

Durner, G.M., et al. 2006. A model for autumn pelagic distribution of adult female polar bears in the Chukchi Sea, 1987–1994. Administrative Report US Geological Survey, Final Report to USFWS.

Durner, G.M., et al. 2007. Predicting 21st-century polar bear habitat distribution from global climate models. US Geological Survey.

Durner, G.M., et al. 2009. Predicting 21st-century polar bear habitat distribution from global climate models. *Ecology Monographs* 79: 25–58.

Durner, G.M., *et al.* (eds). 2018. Polar Bears: Proceedings of the 18th Working Meeting of the IUCN/SSC Polar Bear Specialist Group, 7–11 June 2016, Anchorage, Alaska. IUCN.

Dyck, M. 2016. Estimating the abundance of the M'Clintock Channel polar bear subpopulation by genetic mark-recapture. Status Report, Nunavut Department of Environment, Wildlife Research Section, Igloolik.

Dyck, M. 2017. Estimating the abundance of the Gulf of Boothia polar bear subpopulation by genetic mark-recapture. Interim Field Report to Nunavut Wildlife Boards. Government of Nunavut, Igloolik.

Dyck, M., et al. 2017. 2016 Aerial survey of the Western Hudson Bay polar bear subpopulation. Final report, Nunavut Department of Environment, Wildlife Research Section, Iglolik, NU.

Escajeda, E., et al. 2018. Identifying shifts in maternity den phenology and habitat characteristics of polar bears (*Ursus maritimus*) in Baffin Bay and Kane Basin. *Polar Biology* 41: 87–100.

Fauchald, P., et al. 2014. An assessment of MOSJ - the state of the marine environment around Svalbard and Jan Mayen. Norwegian Polar Institute Report Series no. 145. Available at http://www.mosj.no/en/documents/ [accessed 15 February 2017]

Federal Register announcement (USFWS; 4 October 2017) Endangered and Threatened Wildlife and Plants; 12-Month Findings on Petitions to List 25 Species as Endangered or Threatened Species.

Fedoseev, G.A. 1975. Ecotypes of the ringed seal (Pusa hispida Schreber, 1777) and their reproductive capabilities. In *Biology of the Seal*, K. Ronald and A.W. Mansfield (eds.), pp. 156–160. Rapports et Proces-verbaux des Reunions, Conseil International Pour L'Exploration de la Mer 169.

Ferguson, S.H., et al. 2005. Climate change and ringed seal (*Phoca hispida*) recruitment in Western Hudson Bay. *Marine Mammal Science* 21: 121–135.

Finley, K.J, et al. 1983. A distinctive large breeding population of ringed seal (*Phoca hispida*) inhabiting the Baffin Bay pack ice. *Arctic* 36: 162–173.

Fleck, S. and Herrero, S.H. 1988. *Polar bear-human conflicts*. Contract report prepared for Parks Canada and Department of Renewable Resources, Northwest Territories.

Folger, T. 2018. Last ice. *National Geographic* 233: 90–109.

Frasier, T.R., et al. 2013. Postcopulatory selection for dissimilar gametes maintains heterozygosity in the endangered North Atlantic right whale. *Ecology and Evolution* 3(10): 3483–3494.

Furnell, D.J. and Schweinsburg, R.E. 1984. Population-dynamics of central Canadian Arctic island polar bears. *Journal of Wildlife Management* 48: 722–728.

Gabrielson, K.M., et al. 2015. Thyroid hormones and deiodinase activity in plasma and tissues in relation to high levels of organohalogen contaminants in East Greenland polar bears (*Ursus maritimus*). *Environmental Research* 136: 413–423.

Gjertz, I. and Persen. E. 1987. Confrontations between humans and polar bears in Svalbard. *Polar Research* 5: 253–256.

Gjertz, I., et al. 1993. Polar bears killed in Svalbard 1987–1992. Polar Research 12: 107–109.

Gormezano, L.J. and Rockwell, R.F. 2013a. What to eat now? Shifts in polar bear diet during the ice-free season in western Hudson Bay. *Ecology and Evolution* 3: 3509–3523. DOI: 10.1002/ece3.740.

Gormezano, L.J. and Rockwell, R.F. 2013b. Dietary composition and spatial patterns of polar bear foraging on land in western Hudson Bay. *BMC Ecology* 13: 51. DOI: 10.1186/1472–6785–13–51.

Gosselin, M., et al. 1997. New measurements of phytoplankton and ice algae production in the Arctic Ocean. *Deep-Sea Research II* 44: 1623–1644.

Griffen, B.D. 2018. Modeling the metabolic costs of swimming in polar bears (*Ursus maritimus*). Polar Biology. DOI 10.1007/s00300–017–2209-x.

Hammill, M.O. and Smith T.G. 1991. The role of predation in the ecology of the ringed seal in BarrowStrait, Northwest Territories, Canada. Marine Mammal Science 7: 123–135.

Harris, R.B. 2012. Preface to 'A circumpolar monitoring framework for polar bears.' *Ursus* 23 (sp2): fmiii–fmiii.

Harvey, J.A., et al. 2018. Internet blogs, polar bears, and climate-change denial by proxy. *Bioscience* 68: 281–287

Harwood, L.A., *et al.* 2000. Variation in reproduction and body condition of the ringed seal (*Phoca hispida*) in western Prince Albert Sound, NT, Canada, as assessed through a harvest-based sampling program. *Arctic* 53: 422–431.

Harwood, L.A., et al. 2012. Ringed seals and sea ice in Canada's western Arctic: harvest-based monitoring 1992–2011. Arctic 65: 377–390.

Harwood, L.A., *et al.* 2015. Change in the Beaufort Sea ecosystem: Diverging trends in body condition and/or production in five marine vertebrate species. *Progress in Oceanography* 136: 263-273.

Herreman, J. and Peacock, E. 2013. Polar bear use of a persistent food subsidy: Insights from non-invasive genetic sampling in Alaska. *Ursus* 24(2): 148–163.

Hoelzel, A.R., *et al.* 1993. Elephant seal genetic variation and the use of simulation models to investigate historical population bottlenecks. *Journal of Heredity* 84: 443–449.

Honderich, J.E. 1991. Wildlife as a hazardous resource: an analysis of the historical interaction of humans and polar bears in the Canadian arctic. MA thesis, University of Waterloo, Ontario.

Hunter, C.M., et al. 2007. Polar bears in the Southern Beaufort Sea II: Demography and population growth in relation to sea ice conditions. US Geological Survey. Reston, Virginia.

Hunter, C.M., et al. 2010. Climate change threatens polar bear populations: a stochastic demographic analysis. *Ecology* 91: 2883–2897.

Iles, D.T., et al. 2013. Terrestrial predation by polar bears: not just a wild goose chase. *Polar Biology* 36: 1373–1379.

International Human-Bear Conflicts Workshop. 2009. Polar bear focus day summary (compiled by Colleen Matt). November 17, Canmore, Alberta.

Iverson, S.A., et al. 2014. Longer ice-free seasons increase the risk of nest depredation by polar bears for colonial breeding birds in the Canadian Arctic. *Proceedings of the Royal Society B* 281(1779): 20133128.

Johnson, A.C., et al. 2017. Long-distance movement of a female polar bear from Canada to Russia. Arctic 70(2): 121–128.

Joint Secretariat. 2015. Inuvialuit and Nanuq: A Polar Bear Traditional Knowledge Study. Joint Secretariat, Inuvialuit Settlement Region, Inuvik, Northwest Territories, Canada.

Kaeuffer, R., et al. 2007. Unexpected heterozygosity in an island mouflon population founded by a single pair of individuals. *Proceedings of the Royal Society B* 274: 527–533.

Kearney, S.R., 1989. The polar bear alert program at Churchill, Manitoba. In: Bromely, M. (ed.), *Bear–People Conflict: Proceedings of a Symposium on Management Strategies*, Yellowknife, Northwest Territories Department of Renewable Resources.

Kelly, B.P., et al. 2010. Status review of the ringed seal (*Phoca hispida*). NOAA Technical Memorandum NMFS-AFSC-212.

Kelly, B., et al. 2010. Comment: The Arctic melting pot. Nature 468: 891.

Knudsen, B. 1978. Time budgets of polar bears (*Ursus maritimus*) on North Twin Island, James Bay, during summer. *Canadian Journal of Zoology* 56(7): 1627–1628.

Kolenosky, G.B. and Prevett, J.P. 1983. Productivity and maternity denning of polar bears in Ontario. *Bears: Their Biology and Management* 5: 238–245.

Koop, B.F., et al. 2000. Ancient DNA evidence of a separate origin for North American indigenous dogs. pp. 271–286. *In:* S.J. Crockford (ed.) *Dogs Through Time: An Archaeological Perspective*. Oxford, U.K., Archaeopress S889.

Kovacs, K.M. 2015. *Pagophilus groenlandicus*. The IUCN Red List of Threatened Species 2015: e.T41671A45231087. http://dx.doi.org/10.2305/IUCN.UK.2015--4.RLTS.T41671A452 31087.en.

Kovacs, K.M. 2016a. *Cystophora cristata*. The IUCN Red List of Threatened Species 2016: e.T6204A45225150. http://dx.doi.org/10.2305/IUCN.UK.2016--1.RLTS.T6204A45225150.e

Kovacs, K.M. 2016b. *Erignathus barbatus*. The IUCN Red List of Threatened Species 2016: e.T8010A45225428. Available online http://www.iucnredlist.org/details/full/8010/0.

Kumar, V., et al. 2017. The evolutionary history of bears is characterized by gene flow across species. *Scientific Reports* 7: 46487.

Laidre, K.L., *et al.* 2013. Females roam while males patrol: divergence in breeding season movements of pack-ice polar bears (Ursus maritumus). *Proceedings of the Royal Society B* 280: 20122371.

Laidre, K.L., et al. 2016. AGU 2016. Fall Meeting, San Francisco, presentation of Regehr et al. 2016 paper results. 12 December 2016. https://agu.confex.com/agu/fm16/meetingapp.cgi/Paper/119105. 'GC13I-01: Conservation status of polar bears (Ursus maritimus) in relation to projected sea-ice declines (Invited)'.

Laidre, K.L., et al. 2018a. Range contraction and increasing isolation of a polar bear sub-population in an era of sea-ice loss. *Ecology and Evolution* DOI: 10.1002/ece3.3809.

Laidre, K.L., et al. 2018b. Traditional knowledge about polar bears (Ursus maritimus) in East Greenland: changes in the catch and climate over two decades. *Frontiers in Marine Science* 5 (article 135).

Laidre, K.L., et al. 2018c. Historical and potential future importance of large whales as food for polar bears. Frontiers in Ecology and the Environment doi:10.1002/fee.1963.

Lang, A., et al. 2017. Sea ice thickness and recent Arctic warming *Geophysical Research Letters*. DOI: 10.1002/2016GL071274.

Larcomb, P. and Ridd, P. 2018. The need for a formalised system of Quality Control for environmental policy-science. *Marine Pollution Bulletin* 126 (January): 449–461.

Larsen, T. 1972. Norwegian polar bear hunt, management and research. *Bears: Their Biology and Management* 2: 159–164. http://www.jstor.org/stable/3872579.

Larsen, T. 1985. Polar bear denning and cub production in Svalbard, Norway. *Journal of Wildlife Management* 49: 320–326.

Lee, S.H. and Whitledge, T.E. 2005. Primary and new production in the deep Canada Basin during summer 2002. *Polar Biology* 28: 190–197.

Lehman N, 1998. Genes are not enough. Current Biology 8: 1078–1081 [R722-R724].

Lindqvist, C., et al. 2010. Complete mitochondrial genome of a Pleistocene jawbone unveils the origin of polar bear. *Proceedings of the National Academy of Sciences USA* 107: 5053–5057.

Liu, Y., et al. 2018. Hundreds of unrecognized halogenated contaminants discovered in polar bear blood. *Angewandte Chemie International Edition* 57: 16201–16406.

Lone, K., et al. 2018. Aquatic behaviour of polar bears (Ursus maritimus) in an increasingly ice-free Arctic. *Scientific Reports* 8: 9677.

Lønø, O. 1970. The polar bear (Ursus maritimus Phipps) in the Svalbard area. Norsk Polar-institutt Skrifter 149.

Lowry, L. 2015. *Odobenus rosmarus ssp. divergens*. The IUCN Red List of Threatened Species 2015, e.T61963499A45228901. Online at http://www.iucnredlist.org/details/full/6196349 9/0.

Lowry, L. 2016. *Pusa hispida*. The IUCN Red List of Threatened Species 2016: e.T41672A45231341. Available online http://www.iucnredlist.org/details/full/61382318/0.

Lunn, N.J. and Stenhouse, G.B. 1985. An observation of possible cannibalism by polar bears (*Ursus maritimus*). *Canadian Journal of Zoology* 63: 1516–1517.

Lunn, N.J., et al. (eds.). 2002. Polar Bears: Proceedings of the 13th meeting of the Polar Bear Specialist Group IUCN/SSC, 23–28 June 2001, Nuuk, Greenland. Gland, Switzerland and Cambridge UK, IUCN.

MacCracken, J.G., et al. 2017. Final Species Status Assessment for the Pacific Walrus (Odobenus rosmarus divergens), May 2017 (Version 1.0). US Fish & Wildlife Service, Anchorage, AK.

Matishov, G.G., et al. 2014. Assessment of the amount of polar bears (*Ursus maritimus*) on the basis of perennial vessel counts. *Doklady Earth Sciences* 458 (2): 1312–1316.

McKinney, M.A., et al. 2013. Global change effects on the long-term feeding ecology and contaminant exposures of East Greenland polar bears. *Global Change Biology* 19: 2360–2372.

McLoughlin, P.D., et al. 2003. Population viability of barren-ground grizzly bears in Nunavut and the Northwest Territories. Arctic 56: 185–190.

Miller, S., et al. 2006. Demographics and Behavior of Polar Bears Feeding on Bowhead Whale Carcasses at Barter and Cross Islands, Alaska, 2002–2004. Alaska Outer Continental Shelf (OCS) Study MMS 2006–14, US Dept. of the Interior, Minerals Management Service, Anchorage.

Miller, W., et al. 2012. Polar and brown bear genomes reveal ancient admixture and demographic footprints of past climate change. *Proceedings of the National Academy of Sciences* 109(36): E2382-E2390.

Mittermeier, C. 2018. 'Nothing prepared me for what I saw.' *National Geographic Magazine* August: 36–37. https://www.nationalgeographic.com/magazine/2018/08/explore-through-the-lens-starving-polar-bear-photo/.

Molnar, P.K., et al. 2010. Predicting survival, reproduction and abundance of polar bears under climate change. *Biological Conservation* 143: 1612–1622.

Monnett, C. and Gleason, J.S. 2006. Observations of mortality associated with extended open-water swimming by polar bears in the Alaskan Beaufort Sea. *Polar Biology* 29: 681–687.

Moore, C.R., et al. 2017. Widespread platinum anomaly documented at the Younger Dryas onset in North American sedimentary sequences. *Nature Scientific Reports* 7: 44031.

National Geographic. 2018. 'Editor's note'. *National Geographic Magazine* August: 37. ht tps://www.nationalgeographic.com/magazine/2018/08/explore-through-the-lens-starv ing-polar-bear-photo/.

National Research Council. 2003. *Cumulative Environmental Effects of Oil and Gas Activities on Alaska's North Slope*. The National Academies Press.

Nielsen, S.E., et al. 2013. Environmental, biological and anthropogenic effects on grizzly bear body size: temporal and spatial considerations. *BMC Ecology* 13: 31.

Nowak, R.M. 2003. Walker's Marine Mammals of the World. Johns Hopkins University Press, Baltimore.

Nunavut Polar Bear Co-Management Plan 2018. Unpublished draft document submitted to the Nunavut Wildlife Management Board. 19 November 2018.

Nyugen, L., et al. 2017. Ringed seal (*Pusa hispida*) tooth annuli as an index of reproduction in the Beaufort Sea. *Ecological Indicators* 77: 286–292.

Obbard, M.E. 2008. Southern Hudson Bay polar bear project 2003–2005: Final report. Unpublished report, Wildlife Research and Development Section, Ontario Ministry of Natural Resources, Peterborough, ON.

Obbard, M.E., et al. 2006. Temporal trends in the body condition of Southern Hudson Bay polar bears. Climate Change Research Information Note, No. 3. Ontario Ministry of Natural Resources, Applied Research and Development Branch, Sault Ste. Marie, Ontario, Canada.

Obbard, M.E., et al. (eds.) 2010. Polar Bears: Proceedings of the 15th meeting of the Polar Bear Specialist Group IUCN/SSC, 29 June-3 July, 2009, Copenhagen, Denmark. Gland, Switzerland and Cambridge UK, IUCN.

Obbard, M.E., et al. 2015. Estimating the abundance of the Southern Hudson Bay polar bear subpopulation with aerial surveys. *Polar Biology* 38: 1713–1725.

Obbard, M.E., *et al.* 2016. Trends in body condition in polar bears (*Ursus maritimus*) from the Southern Hudson Bay subpopulation in relation to changes in sea ice. *Arctic Science* 2: 15–32.

Obbard, M.E., et al. 2018. Re-assessing abundance of Southern Hudson Bay polar bears by aerial survey: effects of climate change at the southern edge of the range. *Arctic Science* 4: 634–655.

Olesiuk, P.F., et al. 1990. An assessment of the feeding habits of harbour seals (Phoca vitulina) in the Strait of Georgia, British Columbia, based on scat analysis. *Canadian Technical Reports on Fisheries and Aquatic Sciences* 1730.

Olson, J.W., et al.. 2017. Collar temperature sensor data reveal long-term patterns in Southern Beaufort Sea polar bear den distribution on pack ice and land. *Marine Ecology Progress Series* 564: 211–224.

Overland, J.E. and Wang, M. 2013. When will the summer Arctic be nearly sea ice free? *Geophysical Research Letters* 40: 2097–2101.

Ovodov, N.D., et al. 2011. A 33,000 year old incipient dog from Altai Mountains of Siberia: evidence for the earliest domestication disrupted by the Last Glacial Maximum. *PLoS One* 6(7): e22821.

Ovsyanikov, N. 2010. Polar bear research on Wrangel Island and in the central Arctic Basin. In, Proceedings of the 15th meeting of the Polar Bear Specialist Group IUCN/SSC, 29 June-3 July, 2009, edited by Obbard, M.E., Theimann, G.W., Peacock, E. and DeBryn, T.D., pp. 171–178. Gland, Switzerland and Cambridge UK, IUCN.

Ovsyanikov, N.G. and Menyushina, I.E. 2015. Demographic processes in Chukchi-Alaskan polar bear population as observed in Wrangel Island region. pp. 37–55, In: *Marine Mammals of the Holarctic*, Collection of Scientific Papers. Vol. 2. Moscow.

Packard, A.S. 1886. The former southern limits of the white or polar bear. *American Naturalist* 20(7): 655–659.

Pagano, A.M., et al. 2012. Long-distance swimming by polar bears (*Ursus maritimus*) of the Southern Beaufort Sea during years of extensive open water. *Canadian Journal of Zoology* 90: 663–676.

Pagano, A.M., et al. 2018. High-energy, high-fat lifestyle challenges an Arctic apex predator, the polar bear. *Science* 359 (6375): 568.

PBSG 2017. Summary of polar bear population status per 2017. Update 30 March 2017. http://pbsg.npolar.no/en/status/status-table.html [accessed 17 January 2018].

Peacock, E., et al. 2013. Population ecology of polar bears in Davis Strait, Canada and Greenland. *Journal of Wildlife Management* 77: 463–476.

Pearce, F. 2018. The survivors: Is climate change really killing polar bears? *New Scientist* 3164 (10 February).

Perovich, D., et al. 2017. Sea ice. Arctic Report Card 2017., NOAA.

Pilfold, N.W., et al. 2012. Age and sex composition of seals killed by polar bears in the Eastern Beaufort Sea. *PLoS ONE* 7(7): e41429.

Pilfold, N.W., et al. 2014. Polar bear predatory behaviour reveals seascape distribution of ringed seal lairs. *Population Ecology* 56: 129–138.

Pilfold, N.W., et al. 2015. Multi-temporal factors influence predation for polar bears in a changing climate. *Oikos* 124 (8): 1098–1107.

Pilfold, N.W., et al. 2017. Migratory response of polar bears to sea ice loss: to swim or not to swim. *Ecography* 40: 189–199.

Pomeroy, L.R. 1997. Primary production in the Arctic Ocean estimated from dissolved oxygen. *Journal of Marine Systems* 10: 1–8.

Pongracz, J.D. 2014. Viscount Melville Sound polar bear subpopulation survey. *2014 Annual Report of Wildlife Research in the NWT*, Northwest Territories Environment and Natural Resources Department, pp. 60–63.

Pongracz, J.D., and Derocher, A.E. 2017. Summer refugia habitat of polar bears (*Ursus maritimus*) in the southern Beaufort Sea. *Polar Biology* 40(4): 753–763.

Pongracz, J.D., et al. 2017. Recent hybridization between a polar bear and grizzly bears in the Canadian Arctic. Arctic 70: 151–160.

Post, E., et al. 2013. Ecological consequences of sea-ice decline. Science 341: 519–524.

Rajan, A. and Tol, R.S. 2018. Lipstick on a bear: A comment on internet blogs, polar bears, and climate-change denial by proxy. *EarthArXiv*. eartharxiv.org/ct84n. *BioScience*, submitted.

Ramsay, M.A. and Stirling, I. 1986. On the mating system of polar bears. *Canadian Journal of Zoology* 64: 2142–2151.

Ramsay, M.A. and Stirling, I. 1988. Reproductive biology and ecology of female polar bears (*Ursus maritimus*). *Journal of Zoology London* 214: 601–624.

Ramseier, R.O., et al. 1975. Distribution of the ice thickness in the Beaufort Sea. Beaufort Sea Technical Report #30. Canada Dept. of Environment, Victoria, B.C. Available online.

Regehr, E.V., et al. 2006. Polar bear population status in the Southern Beaufort Sea. US Geological Survey Open-File Report 2006–1337.

Regehr, E.V., et al. 2007. Effects of earlier sea ice breakup on survival and population size of polar bears in Western Hudson Bay. *Journal of Wildlife Management* 71: 2673–2683.

Regehr, E.V., et al. 2016. Conservation status of polar bears (*Ursus maritimus*) in relation to projected sea-ice declines. *Biology Letters* 12: 20160556.

Regehr, E.V., et al. 2018. Integrated population modeling provides the first empirical estimates of vital rates and abundance for polar bears in the Chukchi Sea. *Scientific Reports* 8 (1).

Rode, K.D. and Regehr, E.V. 2010. Polar bear research in the Chukchi and Bering Seas: A synopsis of 2010 field work. Unpublished report to the US Fish and Wildlife Service, Department of the Interior, Anchorage.

Rode, K.D., et al. 2010. Reduced body size and cub recruitment in polar bears associated with sea ice decline. *Ecological Applications* 20(3): 768–782.

Rode, K.D., *et al.* 2012. A tale of two polar bear populations: ice habitat, harvest, and body condition. *Population Ecology* 54: 3–18.

Rode, K.D., et al. 2013. Variation in the response of an Arctic top predator experiencing habitat loss: feeding and reproductive ecology of two polar bear populations. Oral presentation by Karyn Rode, 28th Lowell Wakefield Fisheries Symposium, March 26–29. Anchorage, AK.

Rode, K.D., *et al.* 2014. Variation in the response of an Arctic top predator experiencing habitat loss: feeding and reproductive ecology of two polar bear populations. *Global Change Biology* 20(1): 76–88.

Rode, K.D., et al. 2015. Can polar bears use terrestrial foods to offset lost ice-based hunting opportunities? Frontiers in Ecology and the Environment 13(3): 138–145, doi: 10.1890/140202

Rode, K.D., et al. 2018a. Den phenology and reproductive success of polar bears in a changing climate. *Journal of Mammalogy* DOI: 10.1093/jmammal/gyx181.

Rode, K.D., et al. 2018b Spring fasting behavior in a marine apex predator provides an index of ecosystem productivity. Global Change Biology.

Rogers, M.C., *et al.* 2015. Diet of female polar bears in the southern Beaufort Sea of Alaska: evidence for an emerging alternative foraging strategy in response to environmental change. *Polar Biology* 38(7): 1035–1047.

Rolland, N. and Crockford, S.J. 2005. Late Pleistocene dwarf *Stegodon* from Flores, Indonesia? *Antiquity* 79 (June #304 Project Gallery). http://antiquity/ac.uk/projgall/rolland/.

Rose, D. 2018. 'Why all you've been told about these polar bears could be WRONG.' *The Mail on Sunday,* 30 December. https://www.dailymail.co.uk/news/article-6539067/Why-youve-told-polar-bears-WRONG-Inuits-different-story.html

Schliebe, S., et al. 2008. Effects of sea ice extent and food availability on spatial and temporal distribution of polar bears during the fall open-water period in the southern Beaufort Sea. *Polar Biology* 31: 999–1010.

Sergeant, D.E. 1976. History and present status of populations of harp and hooded seals. *Biological Conservation* 10: 95–118.

Sergeant, D.E. 1991. *Harp Seals, Man and Ice*. Canadian Special Publication of Fisheries and Aquatic Sciences 114. Fisheries and Oceans Canada, Ottawa.

Sha, L., et al. 2016. Solar forcing as an important trigger for West Greenland sea-ice variability over the last millennium. Quaternary Science Reviews 131: 148–156.

Smith, P., et al. 1975. Notes on the present status of the polar bear (*Ursus maritimus*) in Ungava Bay and northern Labrador. *Canadian Wildlife Service, Progress Notes 53*.

Smith, T.G. 1987. The ringed seal, *Phoca hispida*, of the Canadian Western Arctic. *Canadian Bulletin of Fisheries and Aquatic Sciences 216*. Department of Fisheries and Oceans, Ottawa.

Smith, T.G. and Aars, J. 2015. Polar bears (*Ursus maritimus*) mating during late June on the pack ice of northern Svalbard, Norway. *Polar Research* 34: 25786.

Smith, T.G. and Hammill, M.O. 1981. Ecology of the ringed seal, *Phoca hispida*, in its fast ice breeding habitat. *Canadian Journal of Zoology* 59: 966–981.

Smith, T.G. and Stirling, I. 1978. Variation in the density of ringed seal (*Phoca hispida*) birth lairs in the Amundsen Gulf, Northwest Territories. *Canadian Journal of Zoology* 56: 1066–1071.

Smith, T.G., et al. 1991. A review of the development, behavioural and physiological adaptations of the ringed seal, *Phoca hispida*, to life in the Arctic winter. *Arctic* 44: 124–131.

Sonne, C. 2010. Health effects from long-range transported contaminants in Arctic top predators: an integrated review based on studies of polar bears and relevant model species. *Environment International* 36: 461–91.

Sonne, C., et al. 2015. Penile density and globally used chemicals in Canadian and Greenland polar bears. *Environmental Research* 137: 287–291.

Stapleton, S., et al. 2014. Revisiting Western Hudson Bay: using aerial surveys to update polar bear abundance in a sentinel population. Biological Conservation 170: 38–47.

Stapleton, S., et al. 2016. Aerial surveys suggest long-term stability in the seasonally ice-free Foxe Basin (Nunavut) polar bear population. *Marine Mammal Science* 32: 181–201.

Stein, R., et al. 2017a. Arctic Ocean sea ice cover during the penultimate glacial and the last interglacial. *Nature Communications* 8 (373).

Stein, R., et al. 2017b. Holocene variability in sea ice cover, primary production, and Pacific-Water inflow and climate change in the Chukchi and East Siberian Seas (Arctic Ocean). *Journal of Quaternary Science* 32: 362–379.

Stenhouse, G.B., et al. 1988. Some characteristics of polar bears killed during conflicts with humans in the Northwest Territories, 1976–86. *Arctic* 41: 275–278.

Stenson, G.B. 2014. *The status of harp and hooded seals in the North Atlantic*. Report presented at the Scientific Council Meeting, June 2014. Northwest Atlantic Fisheries Organization SCR Doc. 14/026, Serial No. N6321.

Stenson, G.B., et al. 2015. The impact of changing climate and abundance on reproduction in an ice-dependent species, the Northwest Atlantic harp seal, *ICES Journal of Marine Science* 73(2): 250–262.

Stern, H.L. and Laidre, K.L. 2016. Sea-ice indicators of polar bear habitat. *The Cryosphere* doi: 10.5194/tc-10-2027-2016.

Stirling, I. 1974. Midsummer observations on the behavior of wild polar bears (*Ursus maritimus*). *Canadian Journal of Zoology* 52: 1191–1198.

Stirling, I. 2002. Polar bears and seals in the eastern Beaufort Sea and Amundsen Gulf: a synthesis of population trends and ecological relationships over three decades. *Arctic* 55 (Suppl. 1): 59–76.

Stirling, I. and Archibald, R. 1977. Aspects of predation of seals by polar bears. *Journal of the Fisheries Research Board of Canada* 34: 1126–1129.

Stirling, I. and Derocher, A.E. 2007. Melting Under Pressure. *The Wildlife Professional,* Fall: 24–27, 43.

Stirling, I. and Derocher, A.E. 2012. Effects of climate warming on polar bears: a review of the evidence. *Global Change Biology* 18: 2694–2706.

Stirling, I. and Kiliaan, H.P. 1980. Population ecology studies of the polar bear in northern Labrador. *Canadian Wildlife Service Occasional Paper No. 42*.

Stirling, I. and Lunn, N.J. 1997. Environmental fluctuations in arctic marine ecosystems as reflected by variability in reproduction of polar bears and ringed seals. In *Ecology of Arctic Environments*, Woodin, S.J. and Marquiss, M. (eds), pp. 167–181. Blackwell Science, UK.

Stirling, I. and Øritsland, N.A. 1995. Relationships between estimates of ringed seal (*Phoca hispida*) and polar bear (*Ursus maritimus*) populations in the Canadian Arctic. *Canadian Journal of Fisheries and Aquatic Sciences* 52: 2594–2612.

Stirling, I. and Ross, J.E. 2011. Observations of cannibalism by polar bears (*Ursus maritimus*) on summer and autumn sea ice at Svalbard, Norway. *Arctic* 64: 478–482.

Stirling, I. and van Meurs, R. 2015. Longest recorded underwater dive by a polar bear. *Polar Biology* 38 (8): 1301–1304.

Stirling, I., *et al.* 1975a. Distribution and abundance of polar bears in the Eastern Beaufort Sea. Beaufort Sea Tech. Report #2, Dept. Environment, Victoria, B.C.

Stirling, I., et al. 1975b. Distribution and abundance of seals in the Eastern Beaufort Sea. Beaufort Sea Tech. Report #1, Dept. Environment, Victoria, B.C.

Stirling, I., et al. 1977a. The ecology of the polar bear (*Ursus maritimus*) along the western coast of Hudson Bay. *Canadian Wildlife Service Occasional Paper No. 33*.

Stirling, I., et al. 1977b. Polar bear population ecology along the proposed Arctic Islands gas pipeline route, preliminary report. Indian and Northern Affairs Publication QS-8160–015-EE-A1 and ESCOM No. AI-15.

Stirling, I., et al. 1980a. Population ecology studies of the polar bear in the area of southeastern Baffin Island. Canadian Wildlife Service Occasional Paper No. 44. Ottawa.

Stirling, I., et al. 1980b. Proceedings of the 7th meeting of the Polar Bear Specialist Group IUCN/SSC, 30 January-1 February, 1979, Copenhagen, Denmark. Gland, Switzerland and Cambridge UK, IUCN., pp. 45–53.

Stirling, I, et al. 1981. Marine mammals. In: Polynyas in the Canadian Arctic, Stirling, I. and Cleator, H. (eds), pp. 45–58. Canadian Wildlife Service Occasional Paper No. 45. Ottawa.

Stirling, I, et al. 1982. The distribution and abundance of seals in the Eastern Beaufort Sea, 1974–79. Canadian Wildlife Service Occasional Paper 47. Edmonton.

Stirling, I., et al. 1984. Polar bear ecology and environmental considerations in the Canadian High Arctic. pp. 201–222. In Olson, R., Geddes, F. and Hastings, R. (eds.). *Northern Ecology and Resource Management*. University of Alberta Press, Edmonton.

Stirling, I., et al. 1985. Research on polar bears in Canada 1978–80. *In* Polar Bears: Proceedings of the 8th meeting of the Polar Bear Specialist Group IUCN/SSC, Oslo, Norway, 15–19 January 1981. IUCN, Gland, Switzerland. pp. 71–98.

Stirling, I., et al. 1988. Assessment of the polar bear population in the Eastern Beaufort Sea. Final Report to the Northern Oil and Gas Assessment Program. Canadian Wildlife Service, Edmonton, Alberta, Canada.

Stirling, I., *et al.* 1999. Long-term trends in the population ecology of polar bears in Western Hudson Bay in relation to climate change. *Arctic* 52: 294–306.

Stirling, I., et al. 2004. Polar bear distribution and abundance on the southwestern Hudson Bay coast during open water season, in relation to population trends and annual ice patterns. Arctic 57: 15–26.

Stirling, I., et al. 2008. Unusual predation attempts of polar bears on ringed seals in the southern Beaufort Sea: possible significance of changing spring ice conditions. *Arctic* 61: 14–22.

Stroeve, J., et al. 2007. Arctic sea ice decline: Faster than forecast. *Geophysical Research Letters* 34:L09501.

Stroeve, J., et al. 2014. Changes in Arctic melt season and implications for sea ice loss. *Geophysical Research Letters* 41: 1216–1224.

Swaisgood, R.R. and Sheppard, J.K. 2010. The culture of conservation biologists: show me the hope! BioScience 60(8): 626–630.

SWG [Scientific Working Group to the Canada-Greenland Joint Commission on Polar Bear, Executive Summary]. 2016a. Re-Assessment of the Baffin Bay and Kane Basin Polar Bear Subpopulations: Executive Summary for the Final Report to the Canada-Greenland Joint Commission on Polar Bear.

SWG [Scientific Working Group to the Canada-Greenland Joint Commission on Polar Bear]. 2016b. Re-Assessment of the Baffin Bay and Kane Basin Polar Bear Subpopulations: Final Report to the Canada-Greenland Joint Commission on Polar Bear.

Tartu, S., et al. 2016. Geographical area and life history traits influence diet in an Arctic marine predator. *PLoS ONE* 11(5): e0155980.

Taylor, K.C., *et al.* 1997. The Holocene-Younger Dryas transition recorded at Summit, Greenland. *Science* 278(5339): 825–827.

Taylor, M.K., and Lee, J. 1995. Distribution and abundance of Canadian polar bear populations: a management perspective. *Arctic* 48: 147–154.

Taylor, M.K., et al. 1985. Observations of intraspecific aggression and cannibalism in polar bears (Ursus maritimus). *Arctic* 38: 303–309.

Taylor, M.K., *et al.* 2001. Delineating Canadian and Greenland polar bear (*Ursus maritimus*) populations by cluster analysis of movements. *Canadian Journal of Zoology* 79(4): 690–709.

Taylor, M.K., et al. 2006. Demography parameters and harvest-explicit population viability analysis for polar bears in M'Clintock Channel, Nunavut, Canada. *Journal of Wildlife Management* 70: 1667–1673.

Taylor, M.K., *et al.* 2008. Mark-recapture and stochastic population models for polar bears of the High Arctic. *Arctic* 61: 143–152.

Taylor, M.K., et al. 2009. Demography and population viability of polar bears in the Gulf of Boothia, Nunavut. *Marine Mammal Science* 25: 778–796.

Thiemann, G.W., et al. 2008. Polar bear diets and Arctic marine food webs: insights from fatty acid analysis. *Ecological Monographs* 78: 591–613.

Todd, F.S., et al. 1992. Animals at the North Pole. Polar Record 28: 321–322.

Tollit, D.J., et al. 2009. Development and application of DNA techniques for validating and improving pinniped diet estimates. *Ecological Applications* 19: 889–905.

Truett, J.C. (ed.). 1993. Guidelines for Oil and Gas Operations in Polar Bear Habitats. Minerals Management Service Alaska, US Dept. of the Interior, Report 93–0008.

US Fish & Wildlife Service (USFWS). 2008. Determination of threatened status for the polar bear (*Ursus maritimus*) throughout its range. *Federal Register* 73: 28212–28303.

US Fish & Wildlife Service (USFWS). 2010. Polar Bear (*Ursus maritimus*): Chukchi/Bering Seas Stock. Revised Stock Assessment Report (01/01/2010).

US Fish & Wildlife Service (USFWS). 2012a. Threatened status for the Arctic, Okhotsk and Baltic subspecies of the ringed seal. *Federal Register* 77: 76706–76738.

US Fish & Wildlife Service (USFWS). 2012b. Threatened status for the Beringia and Okhotsk distinct population segments of the *Erignathus barbatus nauticus* subspecies of the bearded seal. *Federal Register* 77: 76740–76768.

US Fish & Wildlife Service (USFWS). 2016. Polar bear conservation management plan, final. USFWS, Region 7, Anchorage, Alaska.

US Fish and Wildlife Service (USFWS). 2017. Endangered and Threatened Wildlife and Plants; 12-Month Findings on Petitions to List 25 Species as Endangered or Threatened Species.

US Geological Survey (USGS). 2007. Executive Summary, USGS Science Strategy to Support US Fish and Wildlife Service Polar Bear Listing Decision. Administrative Report, US Geological Survey. Reston, Virginia.

Uspenski, S.M. and Kistchinski, A.A. 1972. New data on the winter ecology of the polar bear (*Ursus maritimus*, Phipps) on Wrangel Island. *Bears: Their Biology and Management* 2: 181–197.

Van de Velde (OMI), F., et al. 2003. Polar bear (*Ursus maritimus*) denning in the area of the Simpson Peninsula, Nunavut. *Arctic* 56: 191–197.

Van Meurs, R. and Splettstoesser, J.F. 2003. Farthest North Polar Bear (Letter to the Editor). *Arctic* 56: 309.

Vibe, C. 1965. The polar bear in Greenland. In, *Proceedings of the First International Scientific Meeting on the Polar Bear.* Fairbanks, Alaska 6–10 September 1965, IUCN Polar Bear Specialist Group. University of Alaska International Conference Proceedings Series, No. 1. pp. 17–25. Washington, DC.

Vibe, C. 1967. *Arctic animals in relation to climatic fluctuations*. Meddelelser om Grønland. 170(5). C.A. Reitzels Forlag, Copenhagen.

Vongraven D. 2013. Circumpolar monitoring framework for polar bears. Presentation 5.1 at the International Polar Bear Forum, December 3–6, Moscow.

Vongraven, D. and Peacock E. 2011. Development of a pan-Arctic monitoring plan for polar bears: background paper. Circumpolar Biodiversity Monitoring Programme, *CAFF Monitoring Series Report No. 1*, CAFF International Secretariat, Akureyri, Iceland. Available at http://www.caff.is/publications/.

Vongraven, D., et al. 2012. A circumpolar monitoring framework for polar bears. *Ursus 23* (sp2): 1–66.

Walsh, J.E., et al. 2017. A database for depicting Arctic sea ice variations back to 1850. *Geographical Review* 107(1): 89–107.

Wang, M. and Overland, J.E. 2012. A sea ice free summer Arctic within 30 years: An update from CMIP5 models. *Geophysical Research Letters* 39: L18501.

Wang, M. and Overland, J.E. 2015. Projected future duration of the sea-ice-free season in the Alaskan Arctic. *Progress in Oceanography* 136: 50–59.

Weber, D.S., et al. 2000. An empirical genetic assessment of the severity of the northern elephant seal population bottleneck. *Current Biology* 10: 1287–1290.

Wendler, G., et al. 2014. Recent sea ice increase and temperature decrease in the Bering Sea area, Alaska. *Theoretical and Applied Climatology* 117: 393–398.

Wiig, Ø. 1998. Survival and reproductive rates for the polar bears at Svalbard. *Ursus* 10: 25–32.

Wiig, O., and Thornassen, J. 1992. Breeding behaviour of polar bears in Hornsund, Svalbard. *Polar Record* 28: 157–159.

Wiig, Ø., et al. 1999. Ringed seal (*Phoca hispida*) breeding in the drifting pack ice of the Barents Sea. *Marine Mammal Science* 15: 595–598.

Wiig, Ø., et al. 2015. Ursus maritimus. The IUCN Red List of Threatened Species 2015: e.T22823A-14871490.

Whiteman, J.P. 2018. Out of balance in the Arctic. Science 359 (6375): 514-515.

Whiteman, J.P., et al. 2015. Summer declines in activity and body temperature offer polar bears limited energy savings. *Science* 349 (6245): 295–298.

Wilder, J.M., et al. 2017. Polar bear attacks on humans: implications of a changing climate. Wildlife Society Bulletin DOI: 10.1002/wsb.783.

York, J., et al. 2016. Demographic and traditional knowledge perspectives on the current status of Canadian polar bear subpopulations. *Ecology and Evolution* 6(9): 2897–2924.

About the Global Warming Policy Foundation

The Global Warming Policy Foundation is an all-party and non-party think tank and a registered educational charity which, while openminded on the contested science of global warming, is deeply concerned about the costs and other implications of many of the policies currently being advocated.

Our main focus is to analyse global warming policies and their economic and other implications. Our aim is to provide the most robust and reliable economic analysis and advice. Above all we seek to inform the media, politicians and the public, in a newsworthy way, on the subject in general and on the misinformation to which they are all too frequently being subjected at the present time.

The key to the success of the GWPF is the trust and credibility that we have earned in the eyes of a growing number of policy makers, journalists and the interested public. The GWPF is funded overwhelmingly by voluntary donations from a number of private individuals and charitable trusts. In order to make clear its complete independence, it does not accept gifts from either energy companies or anyone with a significant interest in an energy company.

Views expressed in the publications of the Global Warming Policy Foundation are those of the authors, not those of the GWPF, its trustees, its Academic Advisory Council members or its directors.

THE GLOBAL WARMING POLICY FOUNDATION

DirectorHonorary PresidentBenny PeiserLord Lawson

BOARD OF TRUSTEES

Lord Donoughue (Chairman)

Lord Fellowes

Rt Revd Dr Peter Forster, Bishop of Chester

Dr Ruth Lea

Charles Moore

Baroness Nicholson

Graham Stringer MP

Lord Turnbull

Lord Lilley

ACADEMIC ADVISORY COUNCIL

Professor Christopher Essex (Chairman)
Sir Samuel Brittan
Sir Ian Byatt
Dr John Constable
Professor Vincent Courtillet
Professor Chairman
Professor Ross McKitrick
Professo

Professor Vincent Courtillot Professor Gwythian Prins
Professor Freeman Dyson Professor Paul Reiter
Christian Gerondeau Dr Matt Ridley

Christian Gerondeau Dr Matt Ridley
Professor Larry Gould Sir Alan Rudge
Professor Ole Humlum Professor Nir Shaviv

Professor Terence Kealey

Bill Kininmonth

Professor Anastasios Tsonis

Professor Deepak Lal

Professor Richard Lindzen

Professor Fritz Vahrenholt

Dr David Whitehouse

GWPF REPORTS

GWPF REPORTS			
1	Montford	The Climategate Inquiries	
2	Ridley	The Shale Gas Shock	
3	Hughes	The Myth of Green Jobs	
4	McKitrick	What Is Wrong With the IPCC?	
5	Booker	The BBC and Climate Change	
6	Montford	Nullius in Verba: The Royal Society and Climate Change	
7	Goklany	Global Warming Policies Might Be Bad for Your Health	
8	Hughes	Why Is Wind Power So Expensive?	
9	Lilley	What Is Wrong With Stern?	
10	Whitehouse	The Global Warming Standstill	
11	Khandekar	The Global Warming-Extreme Weather Link	
12	Lewis and Crok	Oversensitive	
13	Lewis and Crok	A Sensitive Matter	
14	Montford and Shade	Climate Control: Brainwashing in Schools	
15	De Lange and Carter	Sea-level Change: Living with Uncertainty	
16	Montford	Unintended Consequences of Climate Change Policy	
17	Lewin	Hubert Lamb and the Transformation of Climate Science	
18	Goklany	Carbon Dioxide: The Good News	
19	Adams	The Truth About China	
20	Laframboise	Peer Review: Why Scepticism is Essential	
21	Constable	Energy Intensive Users: Climate Policy Casualties	
22	Lilley	£300 Billion: The Cost of the Climate Change Act	
23	Humlum	The State of the Climate in 2016	
24	Curry et al.	Assumptions, Policy Implications and the Scientific Method	
25	Hughes	The Bottomless Pit: The Economics of CCS	
26	Tsonis	The Little Boy: El Niño and Natural Climate Change	
27	Darwall	The Anti-development Bank	
28	Booker	Global Warming: A Case Study in Groupthink	
29	Crockford	The State of the Polar Bear Report 2017	
30	Humlum	State of the Climate 2017	
31	Darwall	The Climate Change Act at Ten	
32	Crockford	The State of the Polar Bear Report 2018	

